

This drawing may contain: Ordnance Survey material by permission of Ordnance Survey on behalf of the Controller of His Majesty's Stationery Office © Crown Copyright, All rights reserved.2024 Reference number 0100031673. Contains Natural Resources Wales information @ Natural Resources Wales and Database Right. All rights Reserved. Contains Ordnance Survey Data. Ordnance Survey Licence number AC0000849444. Crown Copyright and Database Right.



Lowland dry acid grassland

Lowland fen and reedbed

Lowland heathland

Lowland meadow

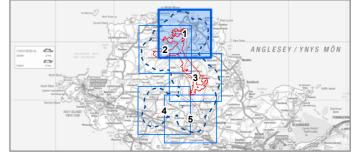
Maritime cliff and slopes

Open mosaic habitats on previously developed land

Purple moor grass and rush pasture

Traditional orchard

- 1. Area used for Local Environmental Records Centre (Cofnod) Data Search.
- 2. Wildlife Sites data supplied by Cofnod.
- 3. Due to availability of priority habitat data from Data Map Wales, not all priority habitat types are shown on the figure.





PROJECT TITLE

PROSIECT MAEN HIR

DRAWING TITLE

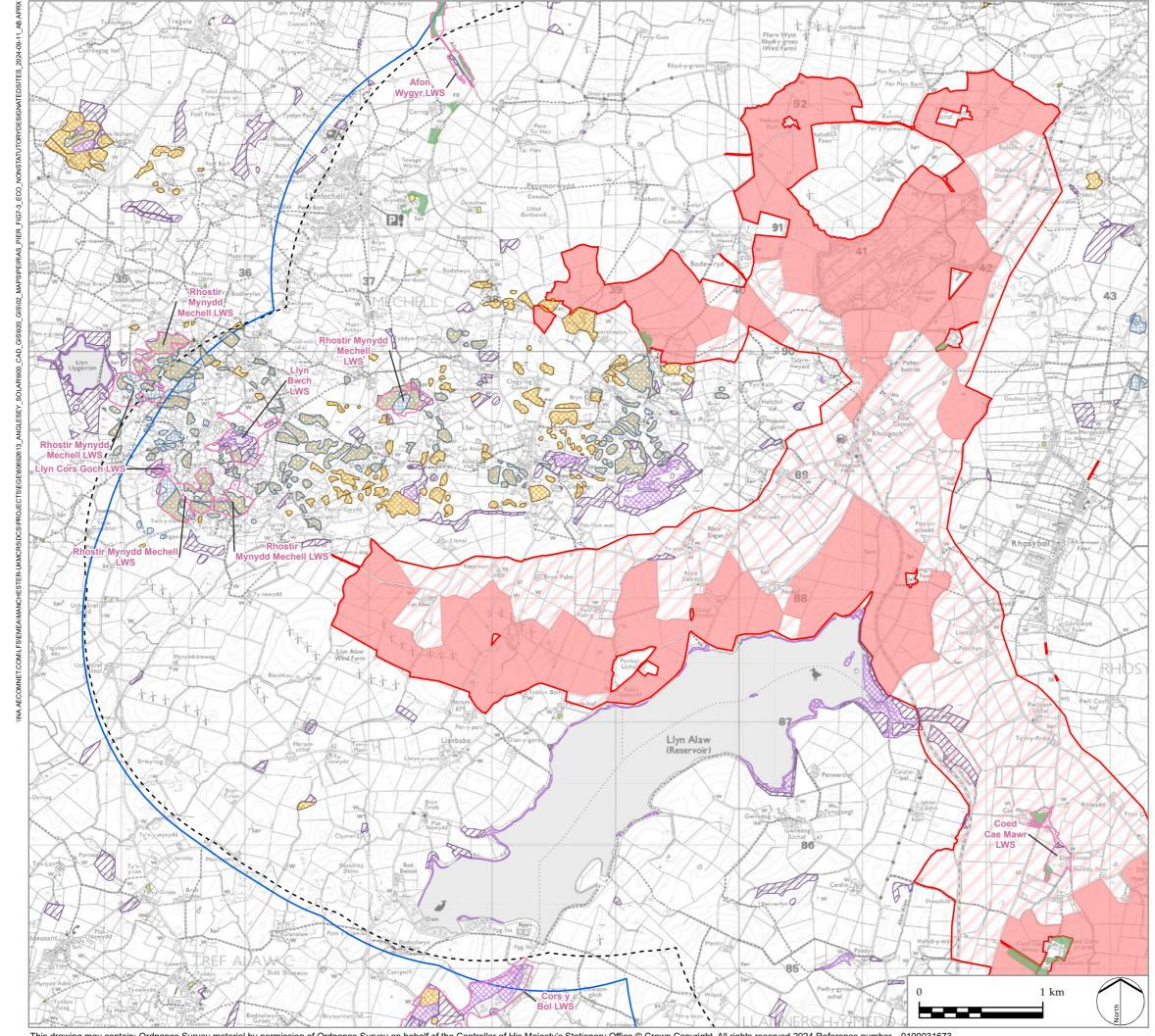
Figure 7-3 Non-Statutory Designated Sites Sheet 1 of 5

T: 0161 359 5684 ISSUED BY Manchester DATE 11 Sep 2024 DRAWN AB / MH SCALE @A3 1:30,000 CHECKED CR **STATUS** PEIR APPROVED EB

DWG. NO.

No dimensions are to be scaled from this drawing. All dimensions are to be checked on site. Area measurements for indicative purposes only.

 $\hbox{@}$ LDA Design Consulting Ltd. Quality Assured to BS EN ISO 9001 : 2015



LEGEND

PEIR Boundary

Solar PV Site and Mitigation and Enhancement Areas

Cable Route Corridor

2km Buffer of PEIR Boundary

Search Area¹

Non-Statutory Designated Sites

5 √ Wildlife Site²

Ancient Woodland

Priority Habitats³

Lowland dry acid grassland

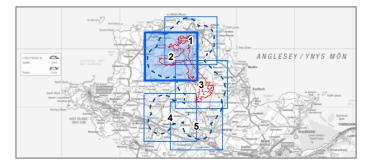
Lowland fen and reedbed

Lowland heathland

Purple moor grass and rush pasture

Traditional orchard

- 1. Area used for Local Environmental Records Centre (Cofnod) Data Search.
 2. Wildlife Sites data supplied by Cofnod.
- 3. Due to availability of priority habitat data from Data Map Wales, not all priority habitat types are shown on the figure.





PROJECT TITLE

PROSIECT MAEN HIR

DRAWING TITLE

Figure 7-3 Non-Statutory Designated Sites Sheet 2 of 5

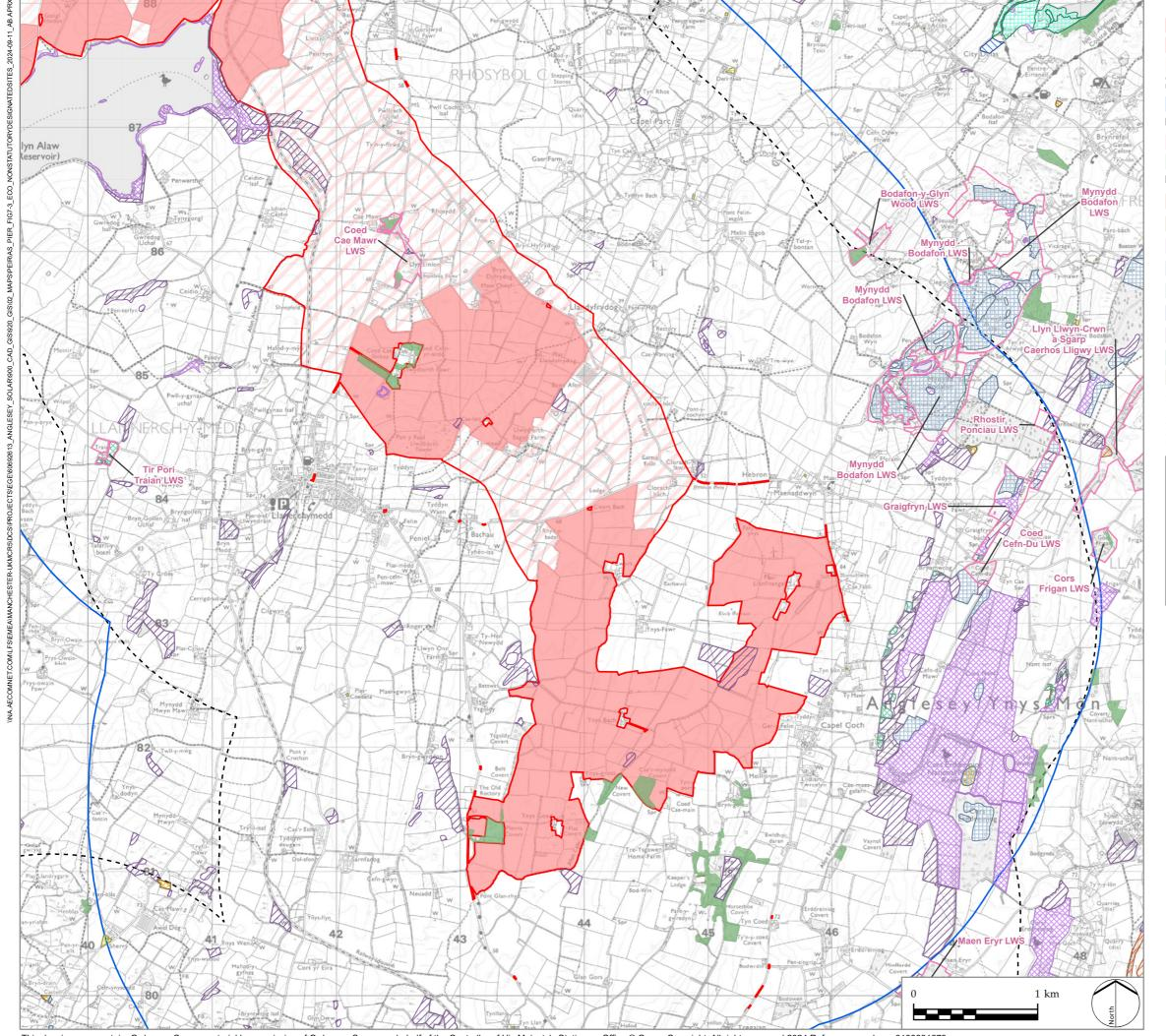
T: 0161 359 5684 ISSUED BY Manchester DATE 11 Sep 2024 DRAWN AB / MH SCALE @A3 1:30,000 CHECKED CR **STATUS** PEIR APPROVED EB

© LDA Design Consulting Ltd. Quality Assured to BS EN ISO 9001 : 2015

DWG. NO.

No dimensions are to be scaled from this drawing. All dimensions are to be checked on site.

Area measurements for indicative purposes only.



This drawing may contain: Ordnance Survey material by permission of Ordnance Survey on behalf of the Controller of His Majesty's Stationery Office © Crown Copyright, All rights reserved.2024 Reference number 0100031673.

Contains Natural Resources Wales information © Natural Resources Wales and Database Right. All rights Reserved. Contains Ordnance Survey Data. Ordnance Survey Licence number AC0000849444. Crown Copyright and Database Right.

LEGEND

PEIR Boundary

Solar PV Site and Mitigation and Enhancement Areas

Cable Route Corridor

2km Buffer of PEIR Boundary

Search Area¹

Non-Statutory Designated Sites

Ancient Woodland

Priority Habitats³

Lowland calcareous grassland

Lowland dry acid grassland

Lowland fen and reedbed

Lowland heathland

Lowland meadow

Maritime cliff and slopes

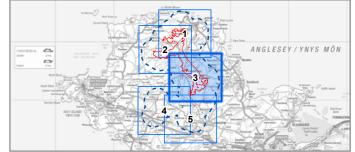
Purple moor grass and rush pasture

Saltmarsh

Traditional orchard

NOTE

- 1. Area used for Local Environmental Records Centre (Cofnod) Data Search.
- 2. Wildlife Sites data supplied by Cofnod.
- 3. Due to availability of priority habitat data from Data Map Wales, not all priority habitat types are shown on the figure.





PROJECT TITLE

PROSIECT MAEN HIR

DRAWING TITLE

Figure 7-3 Non-Statutory Designated Sites Sheet 3 of 5

ISSUED BY Manchester T: 0161 359 5684

DATE 11 Sep 2024 DRAWN AB / MH

SCALE @A3 1:30,000 CHECKED CR

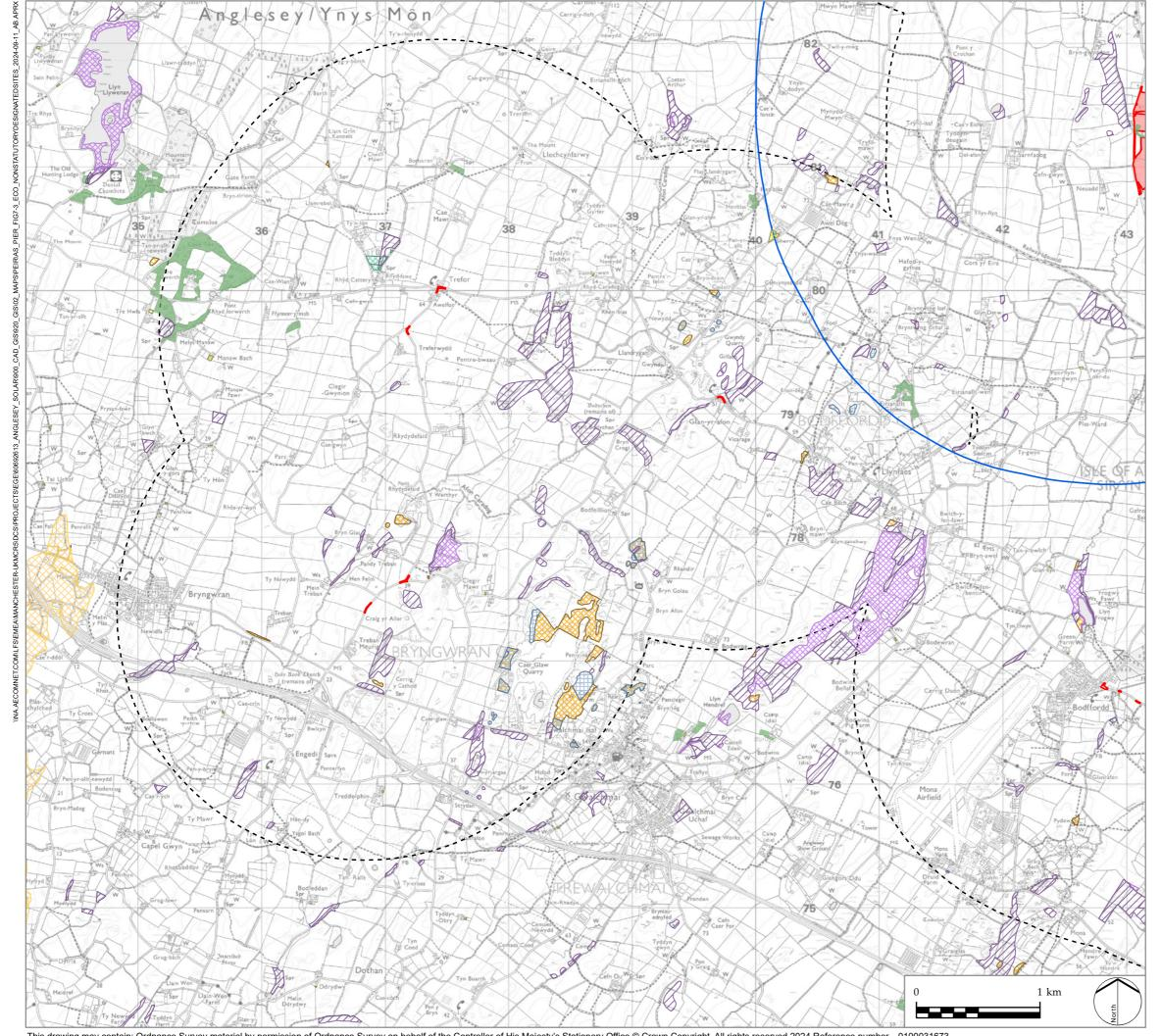
STATUS PEIR APPROVED EB

DWG. NO.

No dimensions are to be scaled from this drawing. All dimensions are to be checked on site.

Area measurements for indicative purposes only.

 $\hbox{@}$ LDA Design Consulting Ltd. Quality Assured to BS EN ISO 9001 : 2015



This drawing may contain: Ordnance Survey material by permission of Ordnance Survey on behalf of the Controller of His Majesty's Stationery Office © Crown Copyright, All rights reserved. 2024 Reference number 0100031673.

Contains Natural Resources Wales information © Natural Resources Wales and Database Right. All rights Reserved. Contains Ordnance Survey Data. Ordnance Survey Licence number AC0000849444. Crown Copyright and Database Right.

LEGEND

PEIR Boundary

Solar PV Site and Mitigation and Enhancement Areas

2km Buffer of PEIR Boundary

Search Area¹

Non-Statutory Designated Sites

Ancient Woodland

Priority Habitats³

Coastal and floodplain grazing marsh

Lowland dry acid grassland

Lowland fen and reedbed

Lowland heathland

Lowland meadow

Purple moor grass and rush pasture

Traditional orchard

- 1. Area used for Local Environmental Records Centre (Cofnod) Data Search.
- 2. Wildlife Sites data supplied by Cofnod.
- 3. Due to availability of priority habitat data from Data Map Wales, not all priority habitat types are shown on the figure.







PROSIECT MAEN HIR

DRAWING TITLE

Figure 7-3 Non-Statutory Designated Sites Sheet 4 of 5

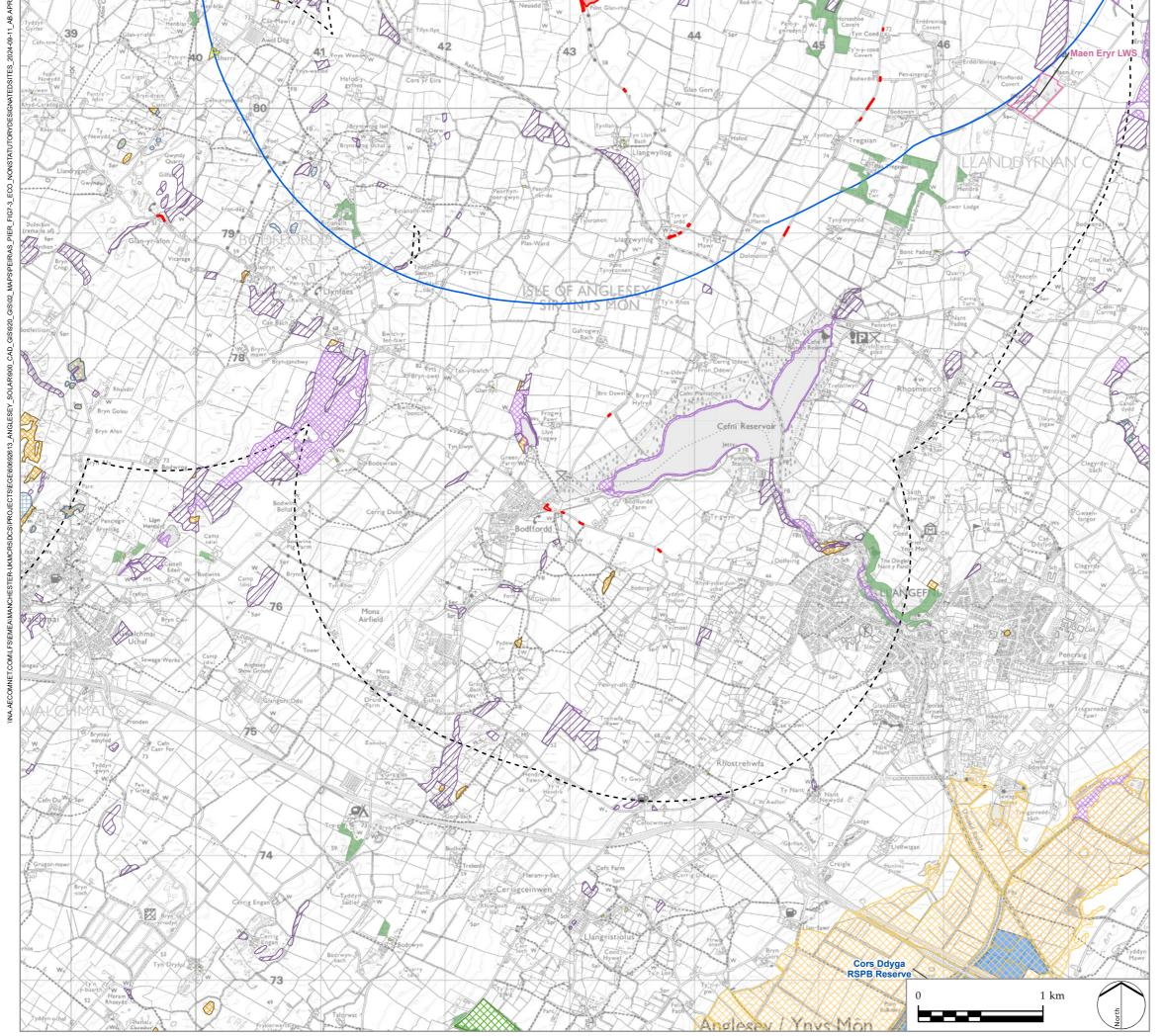
ISSUED BY Manchester T: 0161 359 5684 DATE 11 Sep 2024 DRAWN AB / MH SCALE @A3 1:30,000 CHECKED CR STATUS PEIR APPROVED EB

 $\hbox{@}$ LDA Design Consulting Ltd. Quality Assured to BS EN ISO 9001 : 2015

DWG. NO.

No dimensions are to be scaled from this drawing. All dimensions are to be checked on site.

Area measurements for indicative purposes only.



This drawing may contain: Ordnance Survey material by permission of Ordnance Survey on behalf of the Controller of His Majesty's Stationery Office © Crown Copyright, All rights reserved. 2024 Reference number 0100031673.

Contains Natural Resources Wales information © Natural Resources Wales and Database Right. All rights Reserved. Contains Ordnance Survey Data. Ordnance Survey Licence number AC0000849444. Crown Copyright and Database Right.



Solar PV Site and Mitigation and Enhancement Areas

2km Buffer of PEIR Boundary

Search Area¹

Non-Statutory Designated Sites

Wildlife Site²

RSPB Reserve Ancient Woodland

Priority Habitats³

Coastal and floodplain grazing marsh

Lowland dry acid grassland

Lowland fen and reedbed

Lowland heathland

Lowland meadow

Purple moor grass and rush pasture

Wood-pasture and parkland

Traditional orchard

- Area used for Local Environmental Records Centre (Cofnod) Data Search.
 Wildlife Sites data supplied by Cofnod.
- 3. Due to availability of priority habitat data from Data Map Wales, not all priority habitat types are shown on the figure.







PROSIECT MAEN HIR

DRAWING TITLE

Figure 7-3 Non-Statutory Designated Sites Sheet 5 of 5

ISSUED BY Manchester T: 0161 359 5684 DATE 11 Sep 2024 DRAWN AB / MH SCALE @A3 1:30,000 CHECKED CR **STATUS** PEIR APPROVED EB

DWG. NO.

No dimensions are to be scaled from this drawing. All dimensions are to be checked on site.

Area measurements for indicative purposes only.

© LDA Design Consulting Ltd. Quality Assured to BS EN ISO 9001 : 2015