

#### LEGEND



Site Boundary

Study Area

Cable Route Corridor

Highway Works

Early Medieval



Medieval

Medieval Church



PROJECT TITLE PROSIECT MAEN HIR

DRAWING TITLE
Early Medieval and Medieval Archaeological Remains Maen Hir South

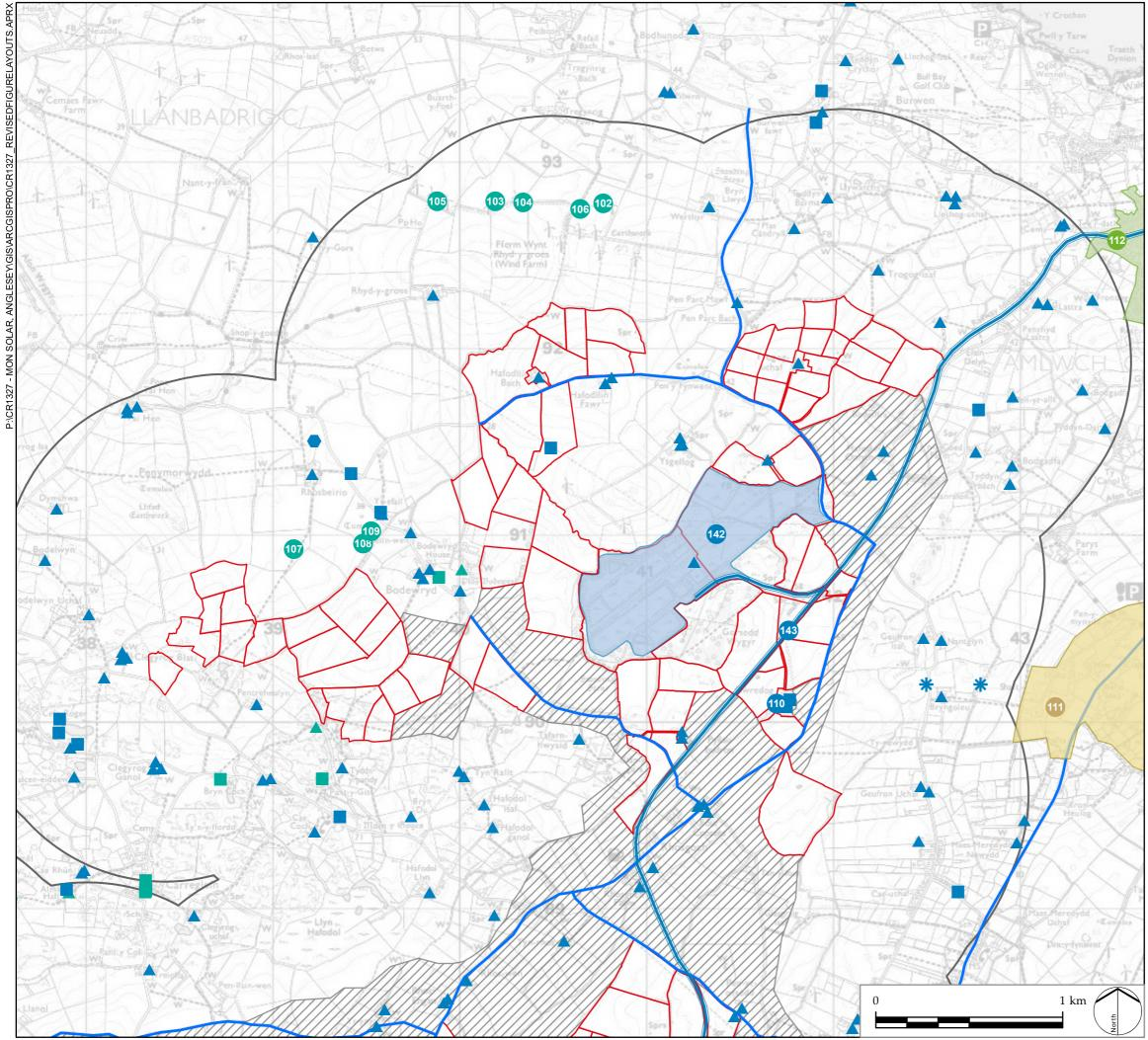
ISSUED BY Andover DATE SCALE @A3 1:25,000 STATUS

25/07/2024 Draft

| T: 01 | 264 347 | 630 |
|-------|---------|-----|
| DRAW  | 'N      | DL  |
| CHEC  | KED     | JS  |
| APPRO | OVED    | JS  |

# DWG. NO. 10

No dimensions are to be scaled from this drawing. All dimensions are to be checked on site. Area measurements for indicative purposes only. @ LDA Design Consulting Ltd. Quality Assured to BS EN ISO 9001:2015© Cotswold Archaeology: 2024



### LEGEND

|   | Site Boundary          |
|---|------------------------|
|   | Study Area             |
|   | Cable Route Corridor   |
|   | Amlwch                 |
|   | Parys Mountain         |
|   | Former Shell Oil Depot |
|   | Highway Works          |
|   | Amlwch to Gaerwen Line |
| • | Post-medieval          |
|   | Post-medieval Farm     |
|   | Post-medieval Building |
|   | Modern Building        |
|   | Modern Farm Building   |
| * | Modern Mine            |
| • | Modern Quarry          |



PROJECT TITLE PROSIECT MAEN HIR

DRAWING TITLE Post-medieval and Modern Archaeological Remains Maen Hir North

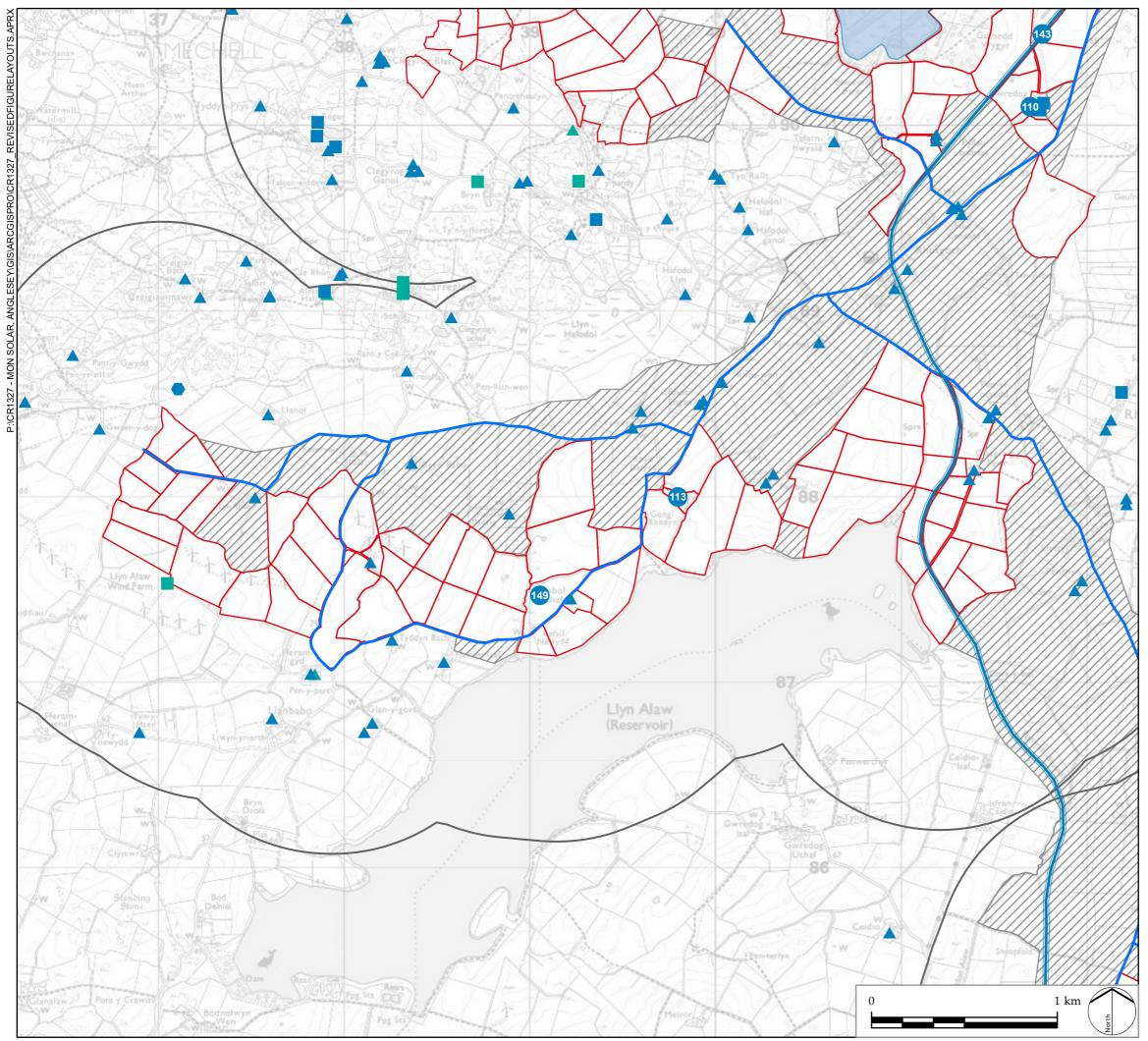
ISSUED BY Andover DATE SCALE @A3 1:20,000 STATUS

25/07/2024 Draft

| T:  | 01264 3 | 47 630 |
|-----|---------|--------|
| DRA | WN      | DL     |
| CHE | CKED    | JS     |
| APP | ROVED   | JS     |

## DWG. NO. 11

No dimensions are to be scaled from this drawing. All dimensions are to be checked on site. Area measurements for indicative purposes only. @ LDA Design Consulting Ltd. Quality Assured to BS EN ISO 9001:2015© Cotswold Archaeology: 2024



This drawing may contain: Ordnance Survey material by permission of Ordnance Survey on behalf of the Controller of Her Majesty's Stationery Office © Crown Copyright, All rights reserved.2024 Reference number 0100031673. OS Open data / © Natural England / © DEFRA / © DECC / © Historic England / © Environment Agency. Contains Ordnance Survey data. Aerial Photography -

|   | Site Boundary           |
|---|-------------------------|
|   | Study Area              |
|   | Cable Route Corridor    |
|   | Former Shell Oil Depot  |
|   | Highway Works           |
|   | Amlwch to Gaerwen Line  |
|   | Post-medieval Farm      |
|   | Post-medieval Building  |
| * | Post-medieval Metalwork |
| • | Modern                  |
|   | Modern Building         |
|   | Modern Farm Building    |
| * | Modern Metalwork        |
| * | Modern Mine             |
|   | Modern Quarry           |



PROJECT TITLE PROSIECT MAEN HIR

DRAWING TITLE Post-medieval and Modern Archaeological Remains Maen Hir Central

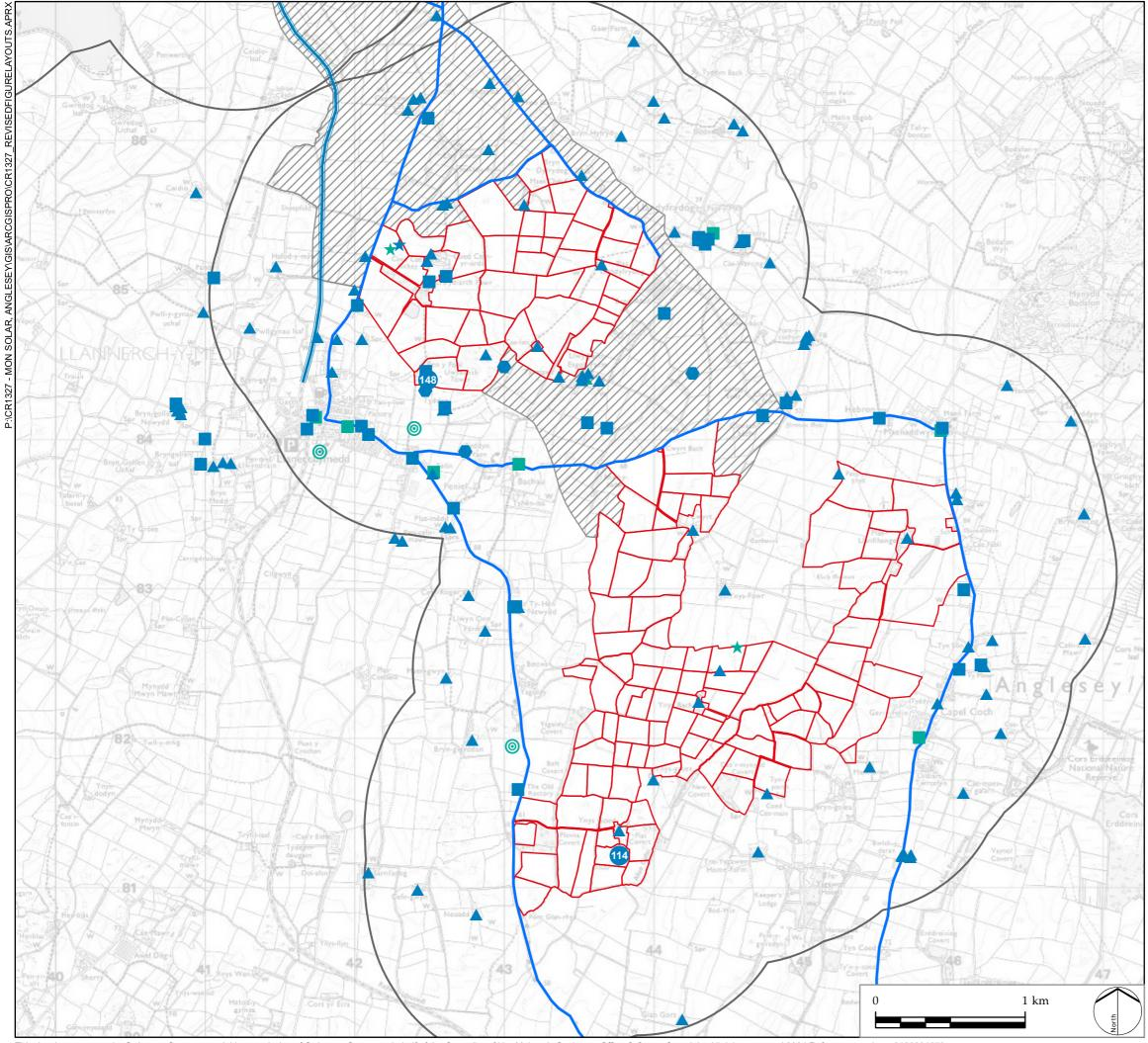
ISSUED BY Andover DATE SCALE @A3 1:20,000 STATUS

25/07/2024 Draft

| T:  | 01264 347 | 7 630 |
|-----|-----------|-------|
| DRA | WN        | DL    |
| CHE | ECKED     | JS    |
| APP | ROVED     | JS    |

# DWG. NO. 12

No dimensions are to be scaled from this drawing. All dimensions are to be checked on site. Area measurements for indicative purposes only. @ LDA Design Consulting Ltd. Quality Assured to BS EN ISO 9001:2015© Cotswold Archaeology: 2024



#### LEGEND

|   | Site Boundary           |
|---|-------------------------|
|   | Study Area              |
|   | Cable Route Corridor    |
|   | Highway Works           |
|   | Amlwch to Gaerwen Line  |
|   | Post-medieval Farm      |
|   | Post-medieval Building  |
| 0 | Post-medieval Coin      |
| * | Post-medieval Metalwork |
| • | Modern                  |
|   | Modern Building         |
|   | Modern Farm Building    |
| * | Modern Metalwork        |
|   | Modern Quarry           |



PROJECT TITLE PROSIECT MAEN HIR

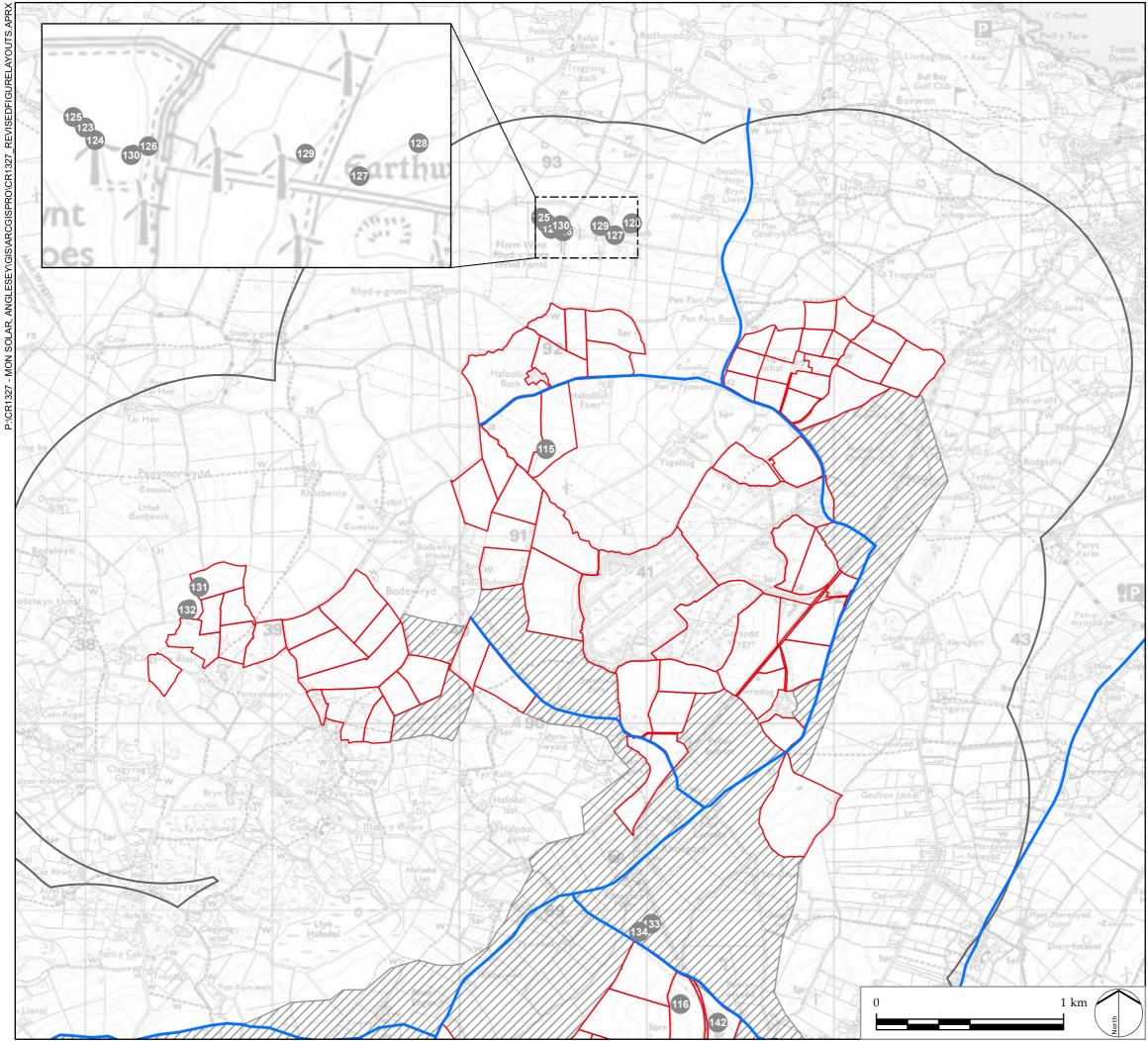
DRAWING TITLE Early Medieval and Medieval Archaeological Remains Maen Hir South

ISSUED BYAndoverDATE25/07/2024SCALE @A31:25,000STATUSDraft


| T:  | 01264 34 | 7 630 |
|-----|----------|-------|
| DR. | AWN      | DL    |
| CH  | ECKED    | JS    |
| API | PROVED   | JS    |

## DWG. NO. 13

No dimensions are to be scaled from this drawing. All dimensions are to be checked on site. Area measurements for indicative purposes only. © LDA Design Consulting Ltd. Quality Assured to BS EN ISO 9001 : 2015 © Cotswold Archaeology: 2024 Sources: Ordnance Survey, Natural Resource Wales, Isle of Anglesey



#### LEGEND



Site Boundary

Study Area

Cable Route Corridor

Highway Works



Undated



PROJECT TITLE PROSIECT MAEN HIR

DRAWING TITLE Undated Archaeological Remains Maen Hir North

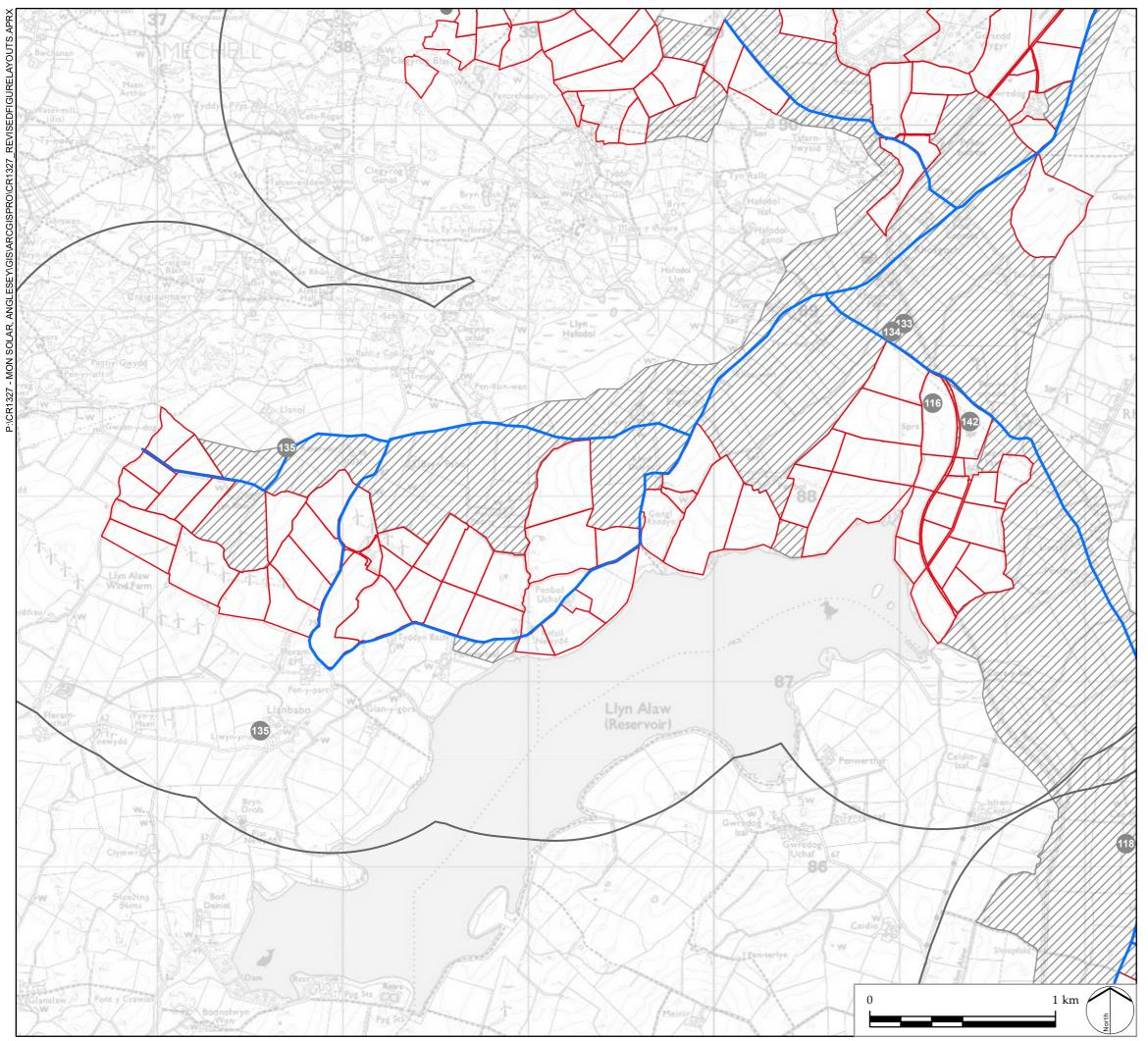
ISSUED BY Andover DATE SCALE @A3 1:20,000 STATUS

25/07/2024 Draft

| T:  | 01264 34 | 7 630 |
|-----|----------|-------|
| DR. | AWN      | DL    |
| CH  | ECKED    | JS    |
| API | PROVED   | JS    |

## DWG. NO. 14

County Council



This drawing may contain: Ordnance Survey material by permission of Ordnance Survey on behalf of the Controller of Her Majesty's Stationery Office © Crown Copyright, All rights reserved.2024 Reference number 0100031673. OS Open data / © Natural England / © DEFRA / © DECC / © Historic England / © Environment Agency. Contains Ordnance Survey data. Aerial Photography -



Site Boundary

Study Area

Cable Route Corridor

Highway Works



Undated



PROJECT TITLE PROSIECT MAEN HIR

DRAWING TITLE Undated Archaeological Remains Maen Hir Central

ISSUED BY Andover DATE SCALE @A3 1:20,000 STATUS

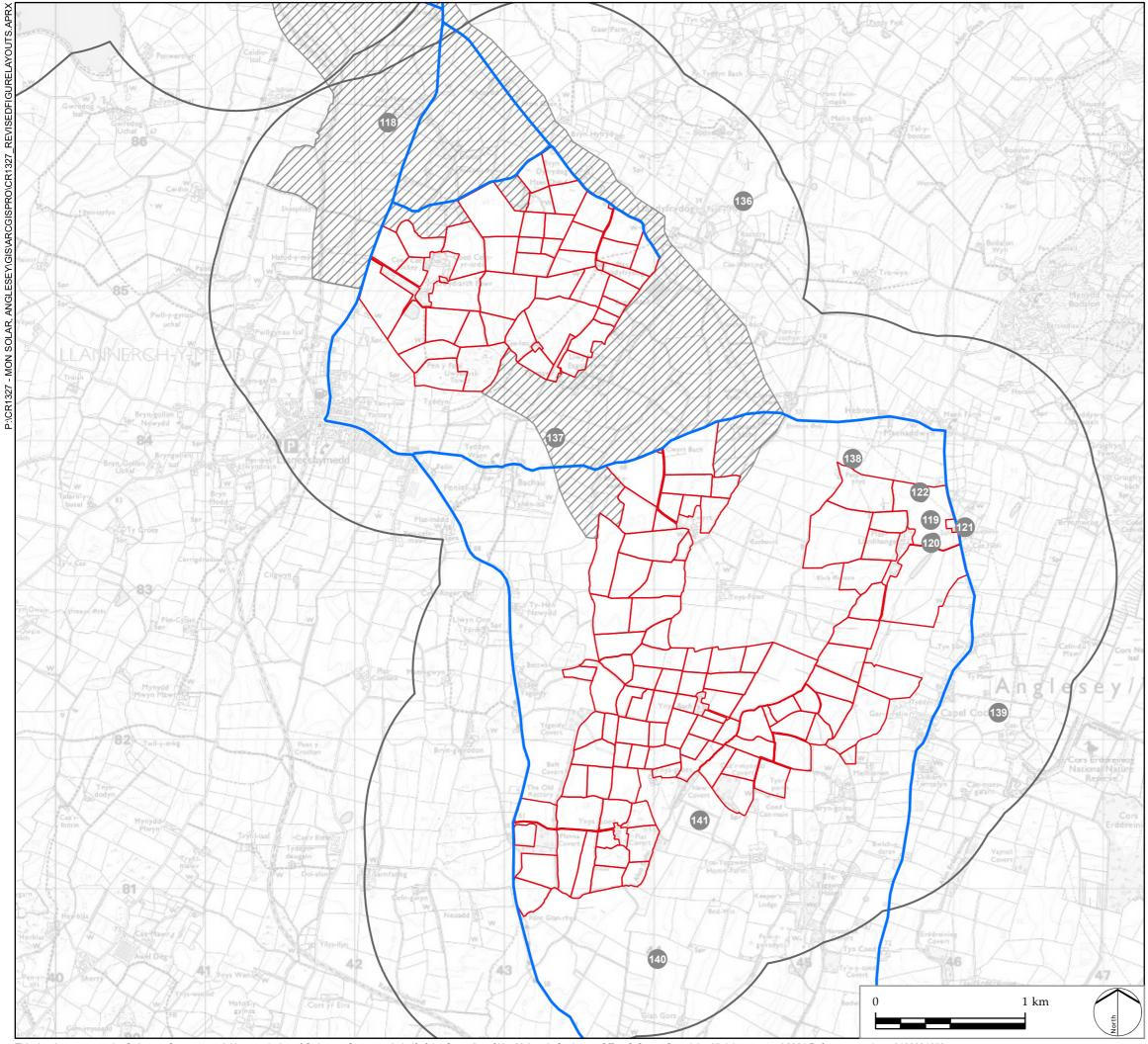
25/07/2024 Draft

| T:  | 01264 34 | 7 630 |
|-----|----------|-------|
| DR. | AWN      | DL    |
| CH  | ECKED    | JS    |
| API | PROVED   | JS    |


## DWG. NO. 15

No dimensions are to be scaled from this drawing. All dimensions are to be checked on site. Area measurements for indicative purposes only. @ LDA Design Consulting Ltd. Quality Assured to BS EN ISO 9001:2015© Cotswold Archaeology: 2024 Sources: Ordnance Survey, Natural Resource Wales, Isle of Anglesey

County Council



This drawing may contain: Ordnance Survey material by permission of Ordnance Survey on behalf of the Controller of Her Majesty's Stationery Office © Crown Copyright, All rights reserved.2024 Reference number 0100031673. OS Open data / © Natural England / © DEFRA / © DECC / © Historic England / © Environment Agency. Contains Ordnance Survey data. Aerial Photography -



Site Boundary

Study Area

Cable Route Corridor

Highway Works



Undated



PROJECT TITLE PROSIECT MAEN HIR

DRAWING TITLE Undated Archaeological Remains Maen Hir South

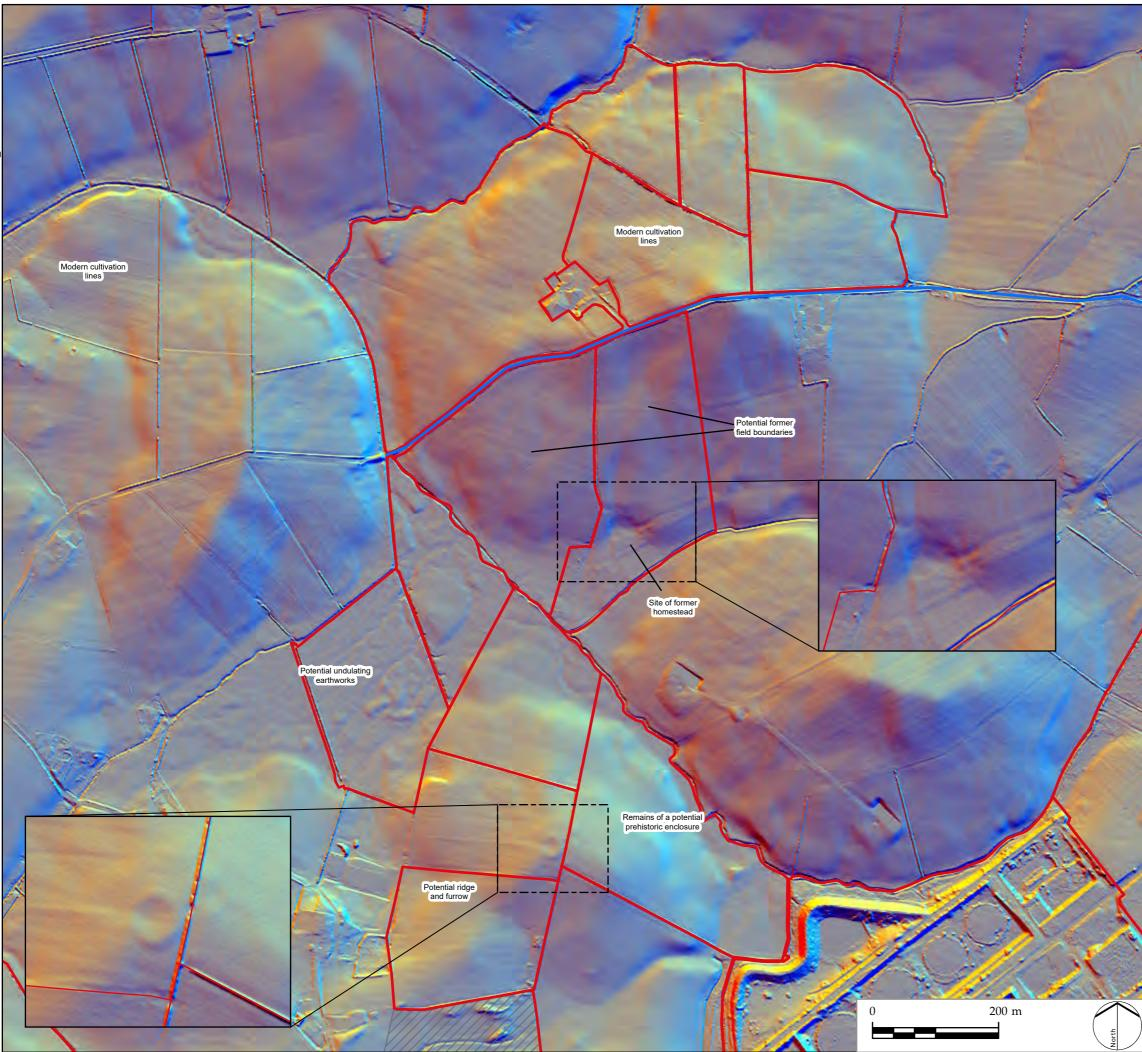
ISSUED BY Andover DATE SCALE @A3 1:25,000 STATUS

25/07/2024 Draft

| T:  | 01264 34 | 7 630 |
|-----|----------|-------|
| DR. | AWN      | DL    |
| CH  | ECKED    | JS    |
| API | PROVED   | JS    |

## DWG. NO. 16

County Council



This drawing may contain: Ordnance Survey material by permission of Ordnance Survey on behalf of the Controller of Her Majesty's Stationery Office © Crown Copyright, All rights reserved.2024 Reference number 0100031673. OS Open data / © Natural England / © DEFRA / © DECC / © Historic England / © Environment Agency. Contains Ordnance Survey data. Aerial Photography -



Site Boundary

Study Area

Cable Route Corridor

Highway Works



PROJECT TITLE PROSIECT MAEN HIR

DRAWING TITLE Maen Hir North

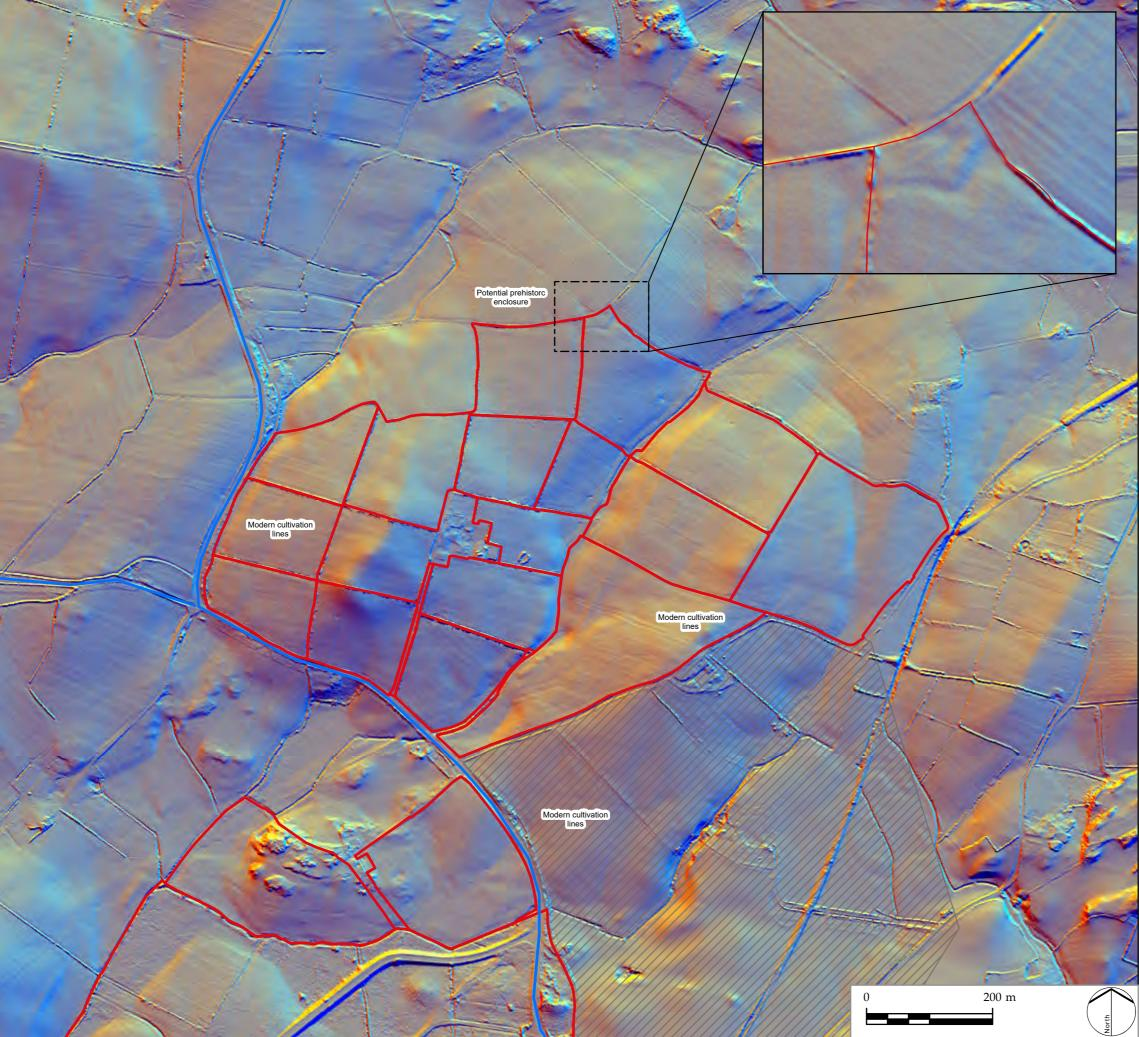
ISSUED BY Andover DATE SCALE @A3 1:6,000 STATUS

25/07/2024 Draft

| T:  | 01264 34 | 7 630 |
|-----|----------|-------|
| DR/ | AWN      | DL    |
| CH  | ECKED    | JS    |
| API | PROVED   | JS    |

## DWG. NO. 17

County Council



This drawing may contain: Ordnance Survey material by permission of Ordnance Survey on behalf of the Controller of Her Majesty's Stationery Office © Crown Copyright, All rights reserved.2024 Reference number 0100031673. OS Open data / © Natural England / © DEFRA / © DECC / © Historic England / © Environment Agency. Contains Ordnance Survey data. Aerial Photography -



Site Boundary

Study Area

Cable Route Corridor

Highway Works



PROJECT TITLE PROSIECT MAEN HIR

DRAWING TITLE Maen Hir North

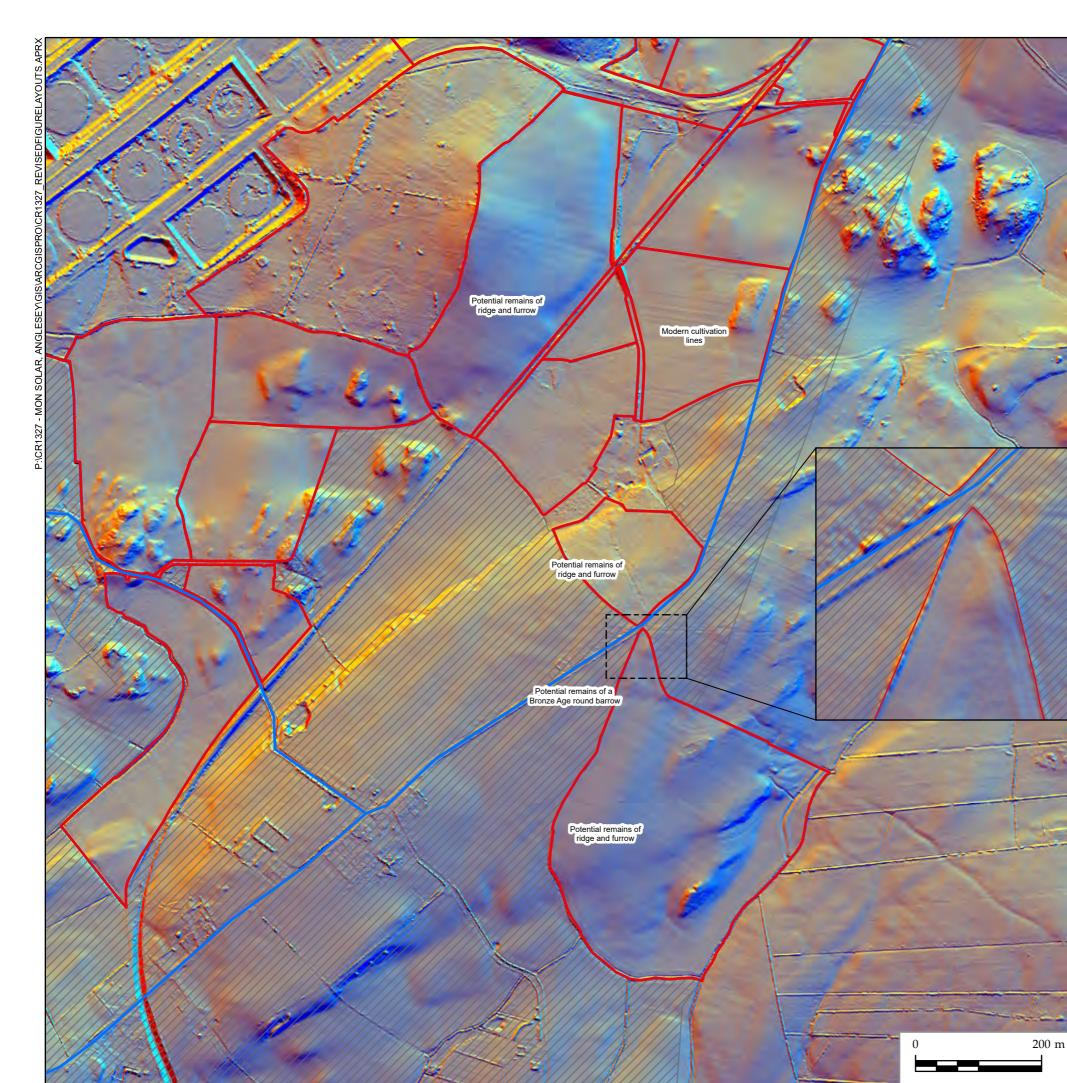
ISSUED BY Andover DATE SCALE @A3 1:6,000 STATUS

25/07/2024 Draft

| T: 01 | 264 347 | 630 |
|-------|---------|-----|
| DRAW  | 'N      | DL  |
| CHEC  | KED     | JS  |
| APPRO | OVED    | JS  |

## DWG. NO. 18

County Council



This drawing may contain: Ordnance Survey material by permission of Ordnance Survey on behalf of the Controller of Her Majesty's Stationery Office © Crown Copyright, All rights reserved.2024 Reference number 0100031673. OS Open data / © Natural England / © DEFRA / © DECC / © Historic England / © Environment Agency. Contains Ordnance Survey data. Aerial Photography -



Site Boundary

Study Area

Cable Route Corridor

Highway Works



PROJECT TITLE PROSIECT MAEN HIR

DRAWING TITLE Maen Hir North

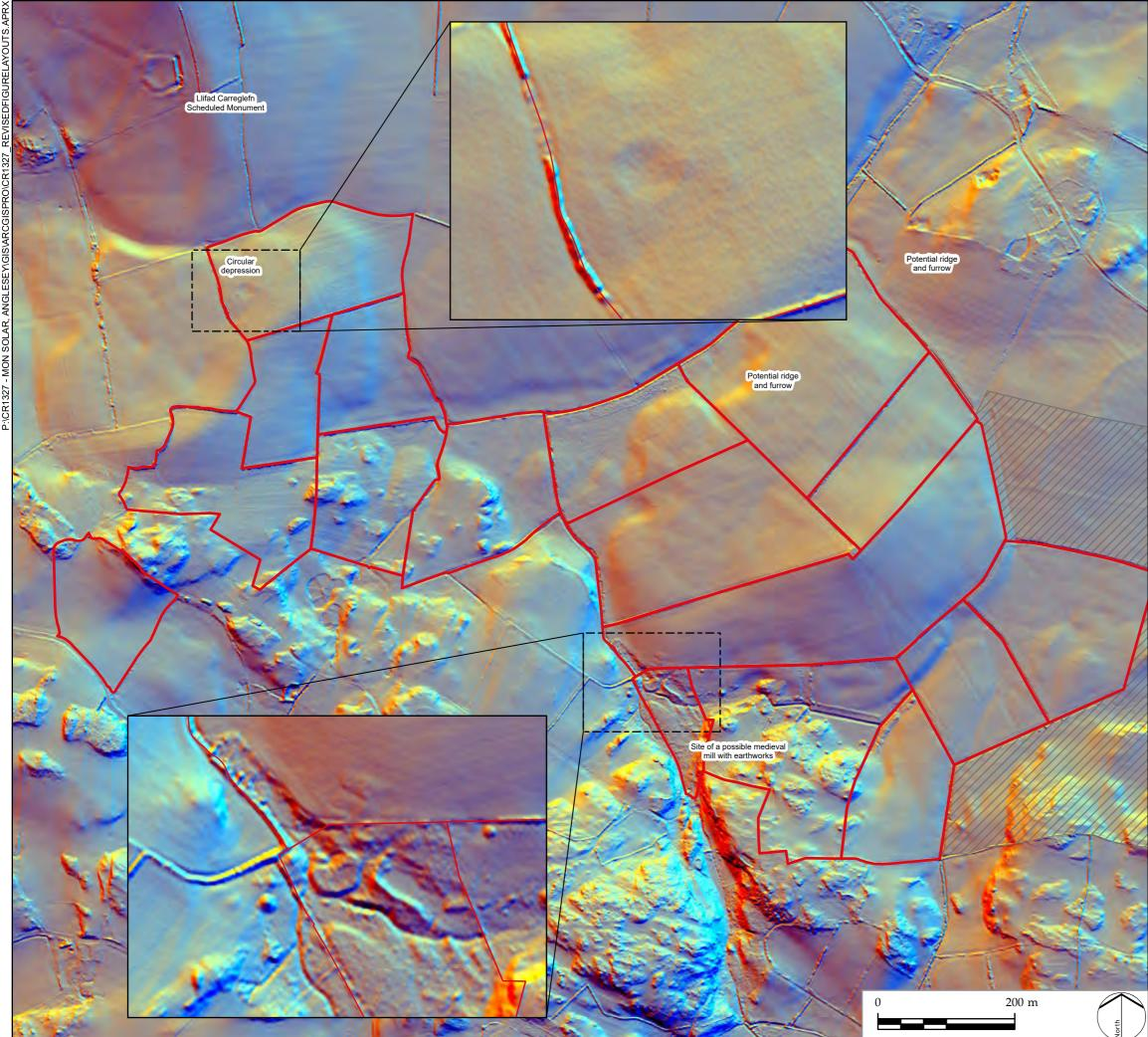
ISSUED BY Andover DATE SCALE @A3 1:6,000 STATUS

25/07/2024 Draft

| T: 01 | 264 347 | 630 |
|-------|---------|-----|
| DRAW  | 'N      | DL  |
| CHEC  | KED     | JS  |
| APPRO | OVED    | JS  |

## DWG. NO. 19

County Council



### LEGEND



Site Boundary

Study Area

Cable Route Corridor

Highway Works



PROJECT TITLE PROSIECT MAEN HIR

DRAWING TITLE Maen Hir North

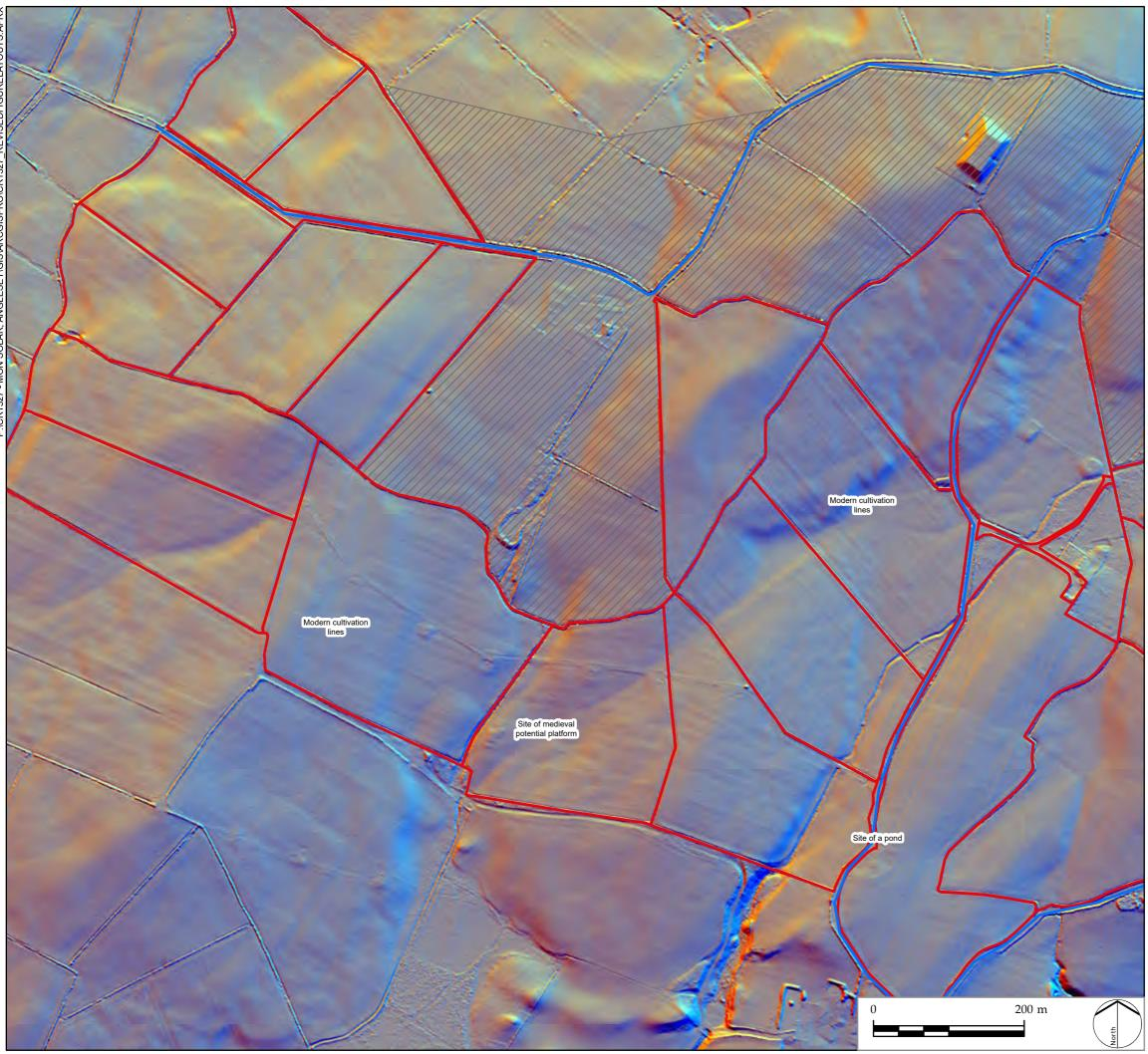
ISSUED BY Andover DATE SCALE @A3 1:5,500 STATUS

25/07/2024 Draft

| T: | 01264 34 | 7 630 |
|----|----------|-------|
| DR | AWN      | DL    |
| CH | ECKED    | JS    |
| AP | PROVED   | JS    |

## DWG. NO. 20

County Council



This drawing may contain: Ordnance Survey material by permission of Ordnance Survey on behalf of the Controller of Her Majesty's Stationery Office © Crown Copyright, All rights reserved.2024 Reference number 0100031673. OS Open data / © Natural England / © DEFRA / © DECC / © Historic England / © Environment Agency. Contains Ordnance Survey data. Aerial Photography -



Site Boundary

Study Area

Cable Route Corridor

Highway Works



PROJECT TITLE PROSIECT MAEN HIR

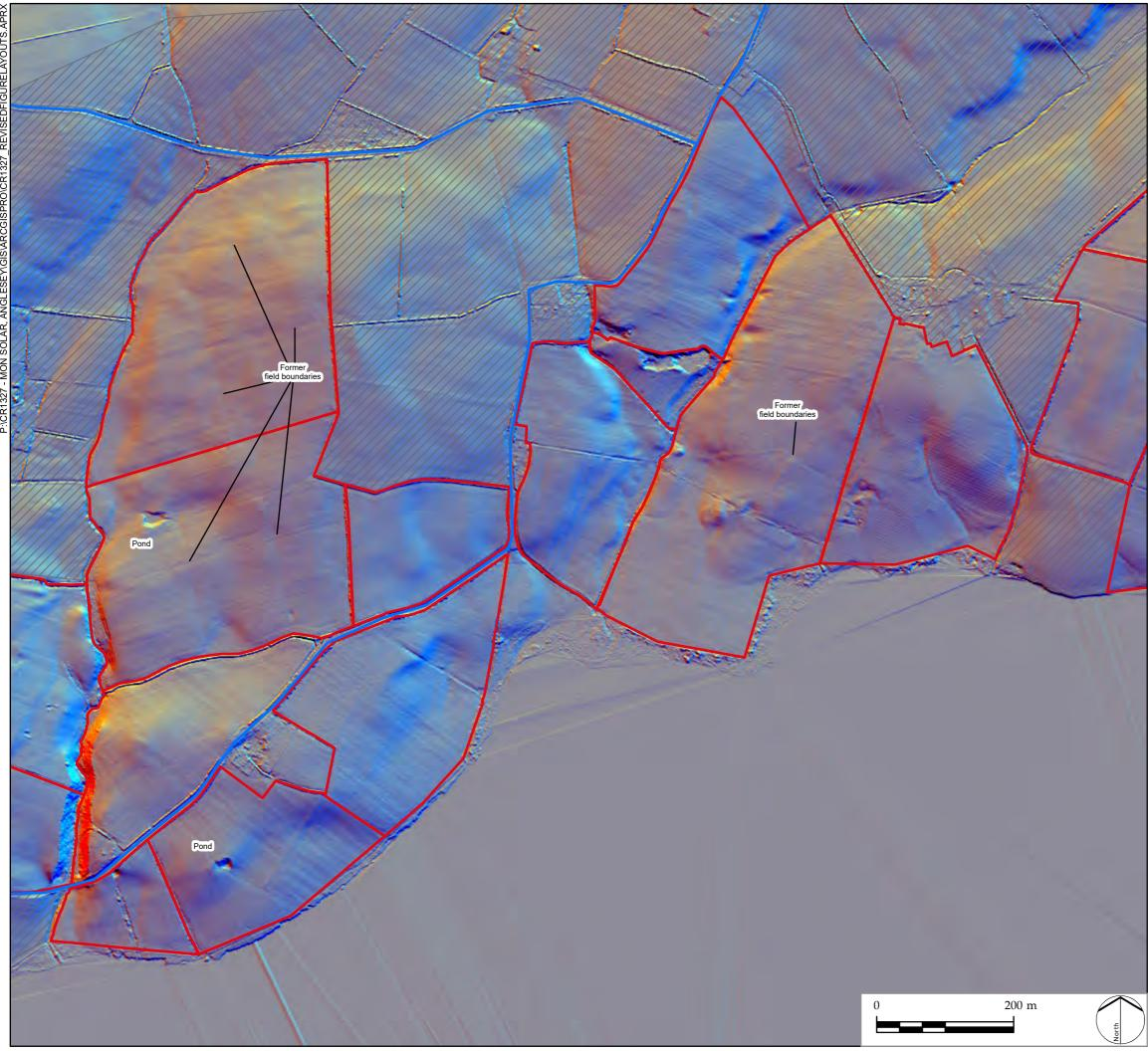
DRAWING TITLE Maen Hir Central

ISSUED BY Andover DATE SCALE @A3 1:5,000 STATUS

09/07/2024 Draft

| T: 01 | 264 347 | 630 |
|-------|---------|-----|
| DRAW  | 'N      | DL  |
| CHEC  | KED     | JS  |
| APPRO | OVED    | JS  |

## DWG. NO. 21



#### LEGEND



Site Boundary

Study Area

Cable Route Corridor

Highway Works



PROJECT TITLE PROSIECT MAEN HIR

DRAWING TITLE Maen Hir Central

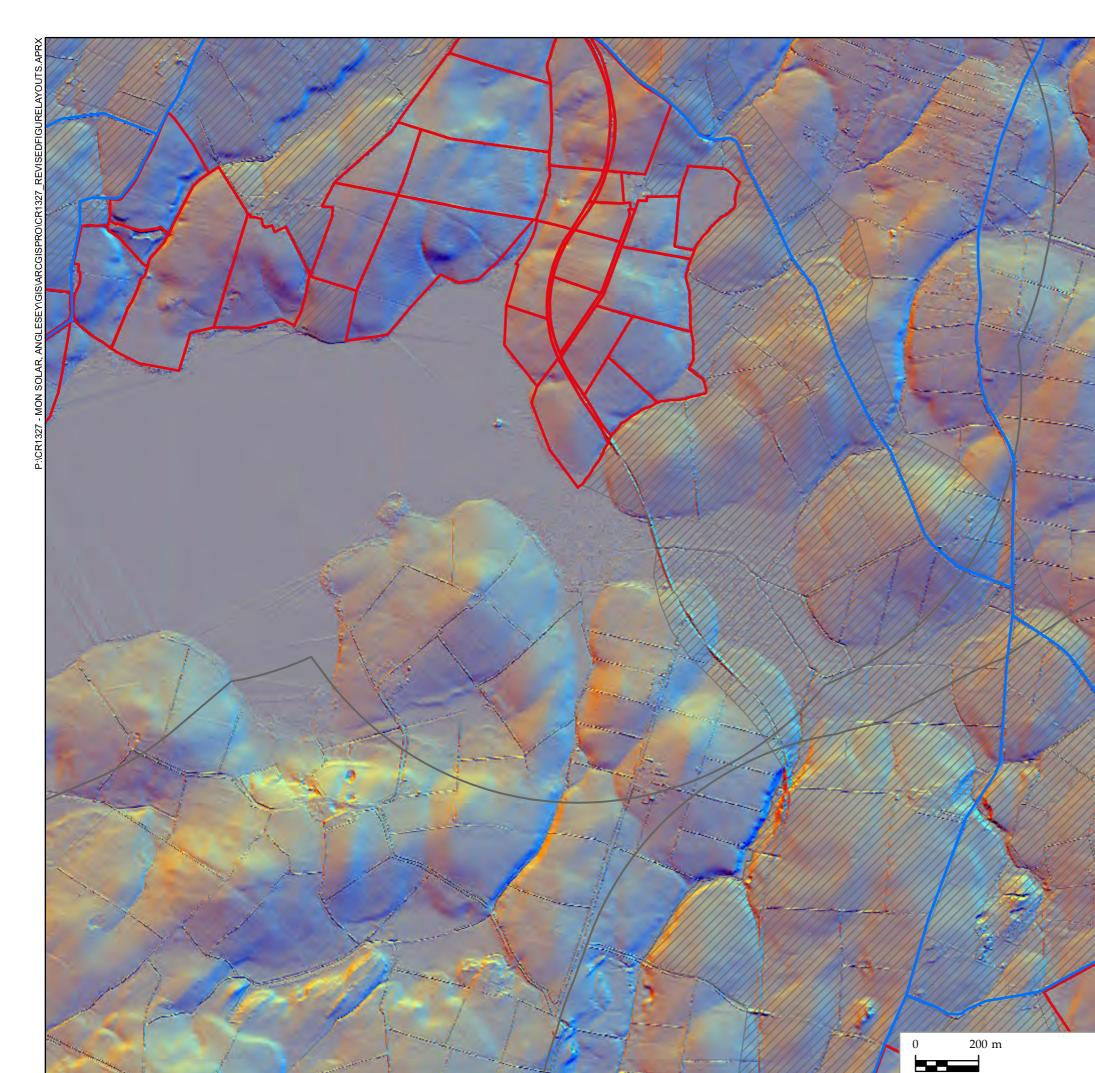
ISSUED BY Andover DATE SCALE @A3 1:5,500 STATUS

09/07/2024 Draft

| T: 01 | 264 347 | 630 |
|-------|---------|-----|
| DRAW  | 'N      | DL  |
| CHEC  | KED     | JS  |
| APPRO | OVED    | JS  |

## DWG. NO. 22

County Council





Site Boundary

Study Area

Cable Route Corridor

Highway Works



PROJECT TITLE PROSIECT MAEN HIR

DRAWING TITLE Maen Hir Central

ISSUED BY Andover DATE SCALE @A3 1:12,000 STATUS

25/07/2024 Draft

| T: 01264 347 | 630 |
|--------------|-----|
| DRAWN        | DL  |
| CHECKED      | JS  |
| APPROVED     | JS  |

## DWG. NO. 23

County Council