

This drawing may contain: Ordnance Survey material by permission of Ordnance Survey on behalf of the Controller of Her Majesty's Stationery Office © Crown Copyright, All rights reserved.2024 Reference number 0100031673. OS Open data / © Natural England / © DEFRA / © DECC / © Historic England / © Environment Agency. Contains Ordnance Survey data. Aerial Photography -



Site Boundary

Study Area

Cable Route Corridor

Highway Works



PROJECT TITLE **PROSIECT MAEN HIR** 

DRAWING TITLE Maen Hir South A

ISSUED BY Andover DATE SCALE @A3 1:7,000 STATUS

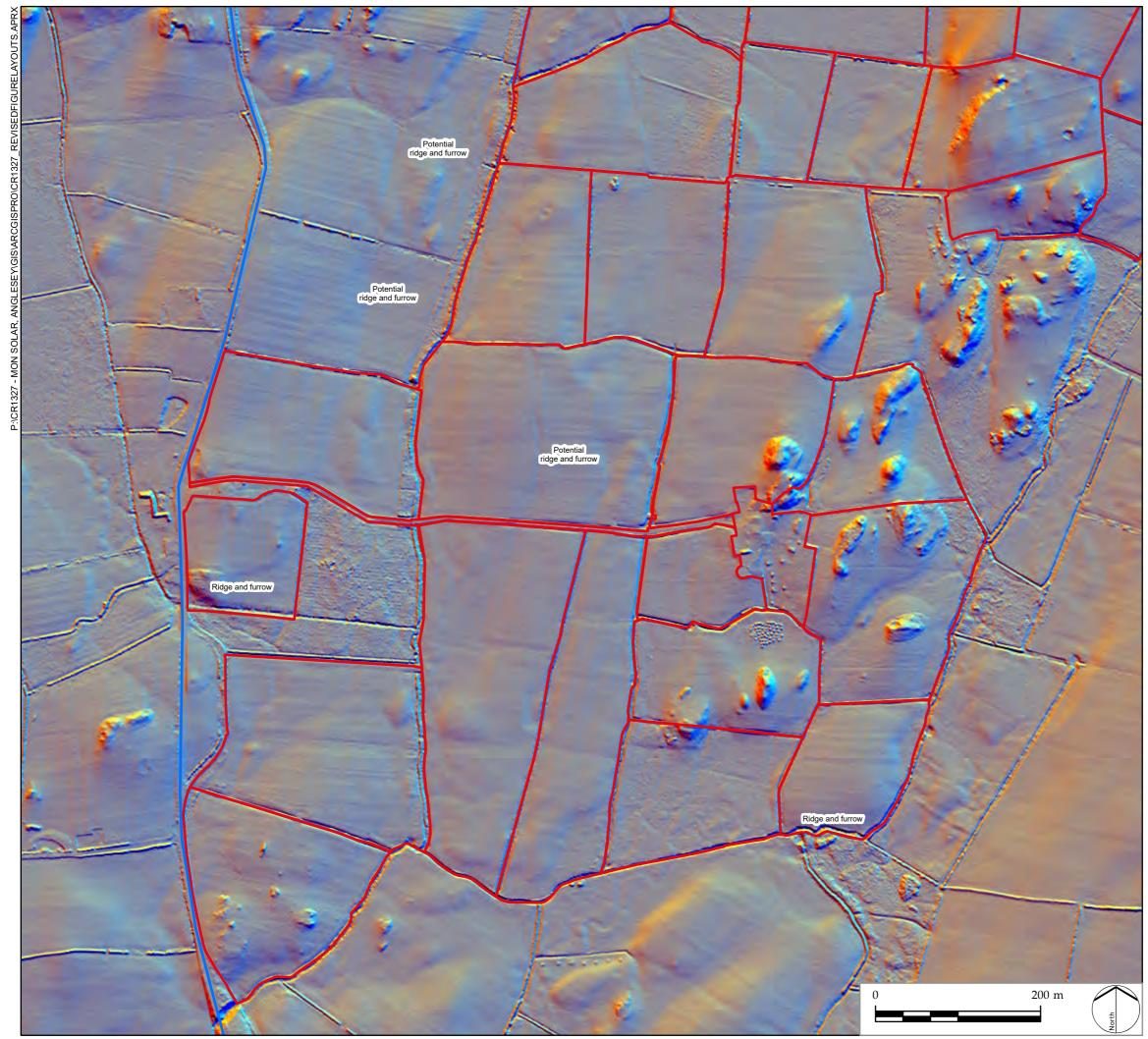
09/07/2024 Draft

T: 01264 347	630
DRAWN	DL
CHECKED	JS
APPROVED	JS

# DWG. NO. 23.1

No dimensions are to be scaled from this drawing. All dimensions are to be checked on site. Area measurements for indicative purposes only. @ LDA Design Consulting Ltd. Quality Assured to BS EN ISO 9001:2015© Cotswold Archaeology: 2024 Sources: Ordnance Survey, Natural Resource Wales, Isle of Anglesey

County Council



This drawing may contain: Ordnance Survey material by permission of Ordnance Survey on behalf of the Controller of Her Majesty's Stationery Office © Crown Copyright, All rights reserved.2024 Reference number 0100031673. OS Open data / © Natural England / © DEFRA / © DECC / © Historic England / © Environment Agency. Contains Ordnance Survey data. Aerial Photography -



Site Boundary

Study Area

Cable Route Corridor

Highway Works



PROJECT TITLE **PROSIECT MAEN HIR** 

DRAWING TITLE Maen Hir South B

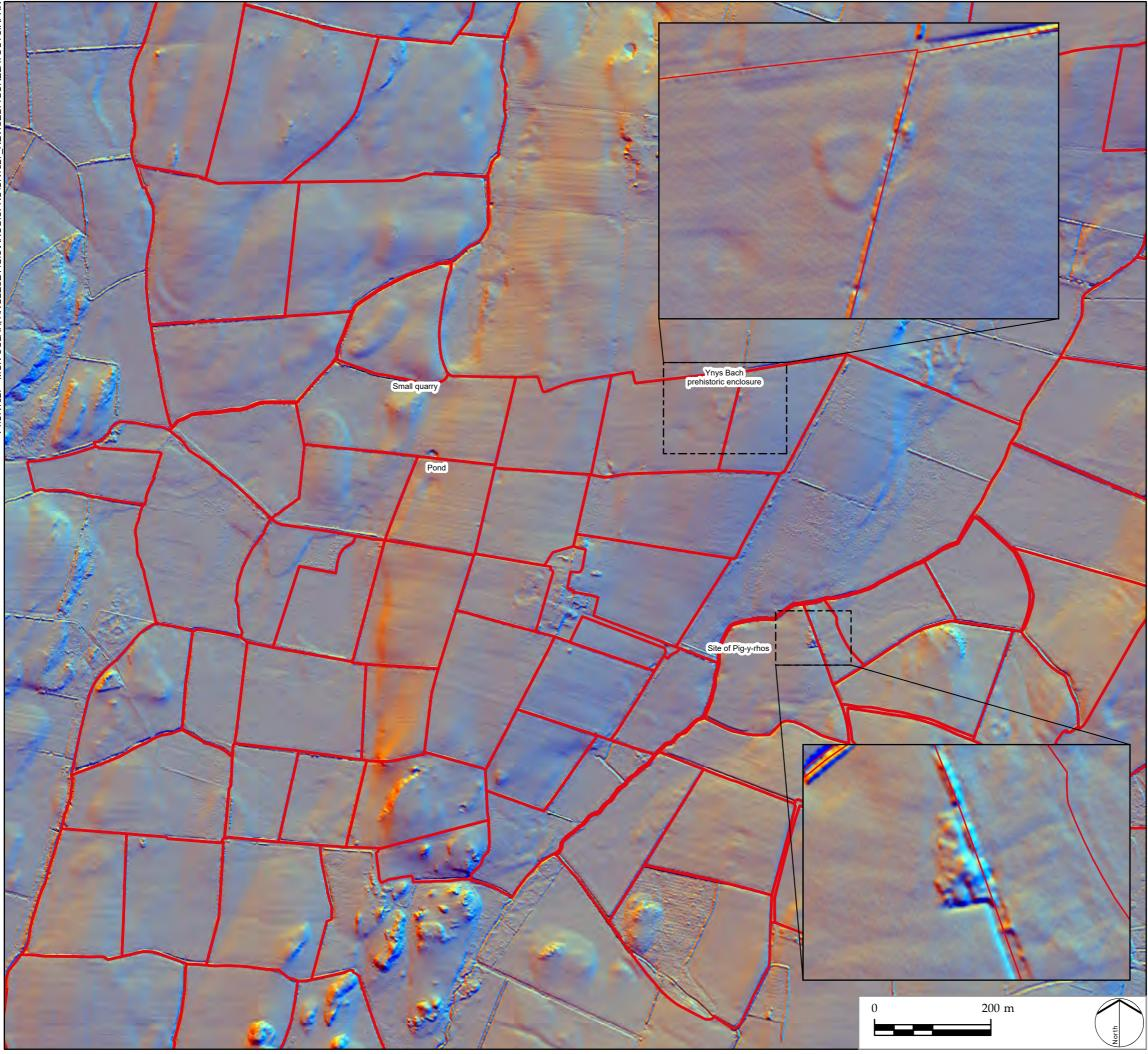
ISSUED BY Andover DATE SCALE @A3 1:4,500 STATUS

09/07/2024 Draft

T: 01	264 347	630
DRAW	'N	DL
CHEC	KED	JS
APPRO	OVED	JS

## DWG. NO. 24

No dimensions are to be scaled from this drawing. All dimensions are to be checked on site. Area measurements for indicative purposes only. @ LDA Design Consulting Ltd. Quality Assured to BS EN ISO 9001:2015© Cotswold Archaeology: 2024 Sources: Ordnance Survey, Natural Resource Wales, Isle of Anglesey County Council



This drawing may contain: Ordnance Survey material by permission of Ordnance Survey on behalf of the Controller of Her Majesty's Stationery Office © Crown Copyright, All rights reserved.2024 Reference number 0100031673. OS Open data / © Natural England / © DEFRA / © DECC / © Historic England / © Environment Agency. Contains Ordnance Survey data. Aerial Photography -



Site Boundary

Study Area

Cable Route Corridor

Highway Works



PROJECT TITLE PROSIECT MAEN HIR

DRAWING TITLE Maen Hir South B

ISSUED BY Andover DATE SCALE @A3 1:6,500 STATUS

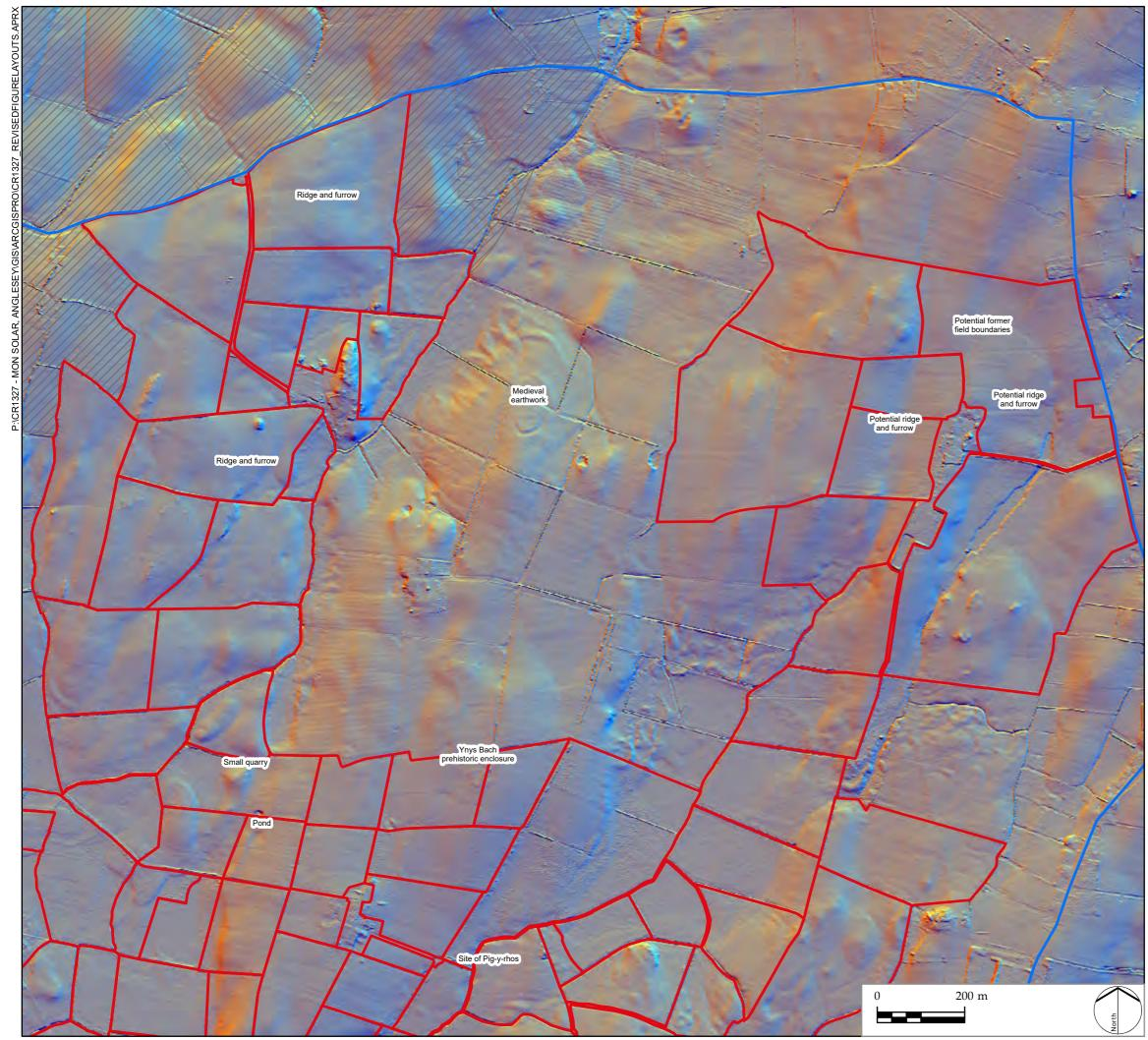
09/07/2024 Draft

T: 01	264 347	630
DRAW	'N	DL
CHEC	KED	JS
APPRO	OVED	JS

## DWG. NO. 25

County Council

No dimensions are to be scaled from this drawing. All dimensions are to be checked on site. Area measurements for indicative purposes only. @ LDA Design Consulting Ltd. Quality Assured to BS EN ISO 9001:2015© Cotswold Archaeology: 2024 Sources: Ordnance Survey, Natural Resource Wales, Isle of Anglesey



This drawing may contain: Ordnance Survey material by permission of Ordnance Survey on behalf of the Controller of Her Majesty's Stationery Office © Crown Copyright, All rights reserved.2024 Reference number 0100031673. OS Open data / © Natural England / © DEFRA / © DECC / © Historic England / © Environment Agency. Contains Ordnance Survey data. Aerial Photography -



Site Boundary

Study Area

Cable Route Corridor

Highway Works



PROJECT TITLE PROSIECT MAEN HIR

DRAWING TITLE Maen Hir South B

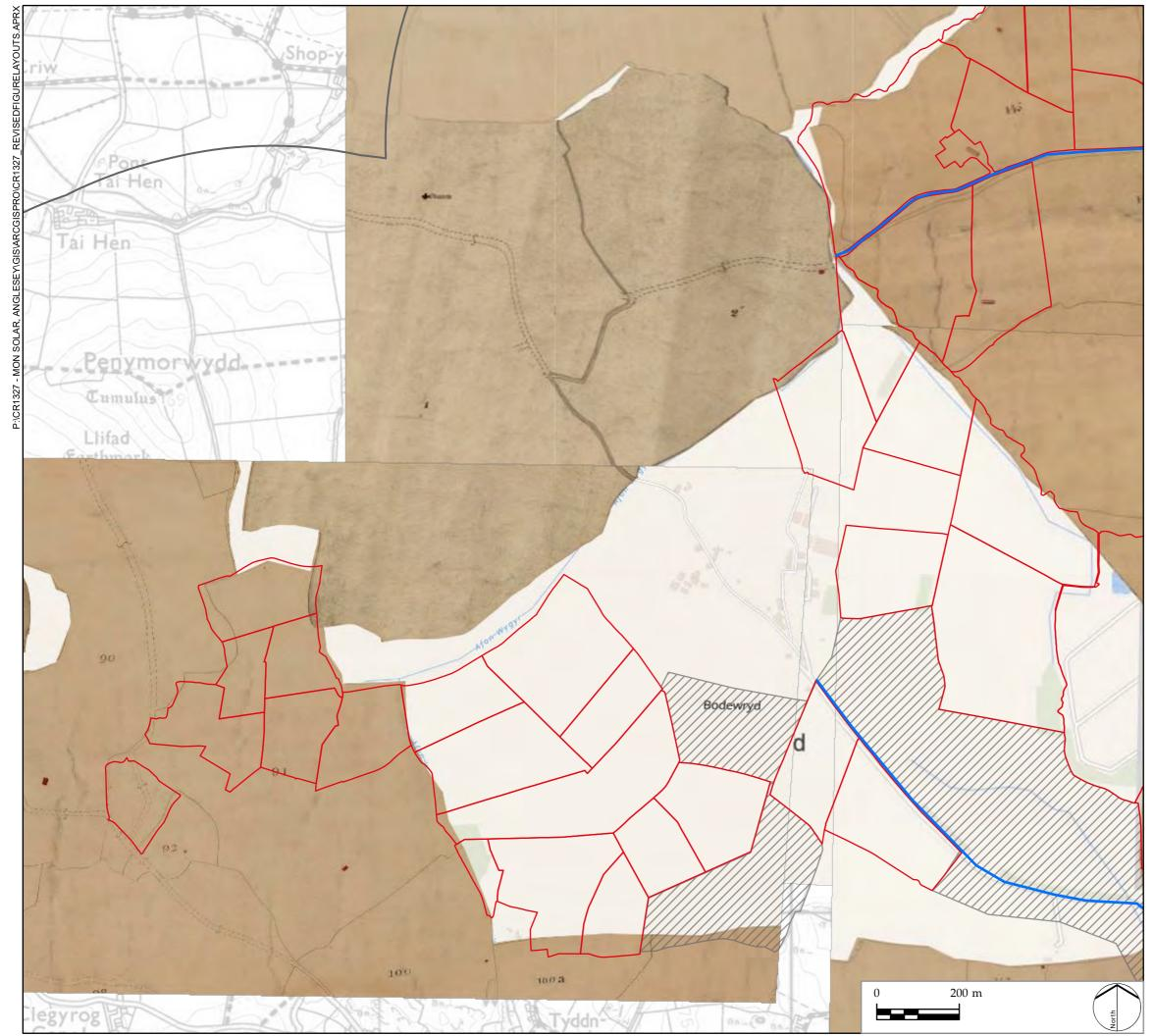
ISSUED BY Andover DATE SCALE @A3 1:8,500 STATUS

09/07/2024 Draft


T: 01	264 347	630
DRAW	'N	DL
CHEC	KED	JS
APPRO	OVED	JS

## DWG. NO. 26

No dimensions are to be scaled from this drawing. All dimensions are to be checked on site. Area measurements for indicative purposes only. @ LDA Design Consulting Ltd. Quality Assured to BS EN ISO 9001:2015© Cotswold Archaeology: 2024 Sources: Ordnance Survey, Natural Resource Wales, Isle of Anglesey County Council



This drawing may contain: Ordnance Survey material by permission of Ordnance Survey on behalf of the Controller of Her Majesty's Stationery Office © Crown Copyright, All rights reserved.2024 Reference number 0100031673. OS Open data / © Natural England / © DEFRA / © DECC / © Historic England / © Environment Agency. Contains Ordnance Survey data. Aerial Photography -



Site Boundary

Study Area

Cable Route Corridor

Highway Works



PROJECT TITLE **PROSIECT MAEN HIR** 

DRAWING TITLE Llanbadrig and Amlwch Parish Tithe Maps - Maen Hir North

ISSUED BY DATE SCALE @A3 1:9,000 STATUS

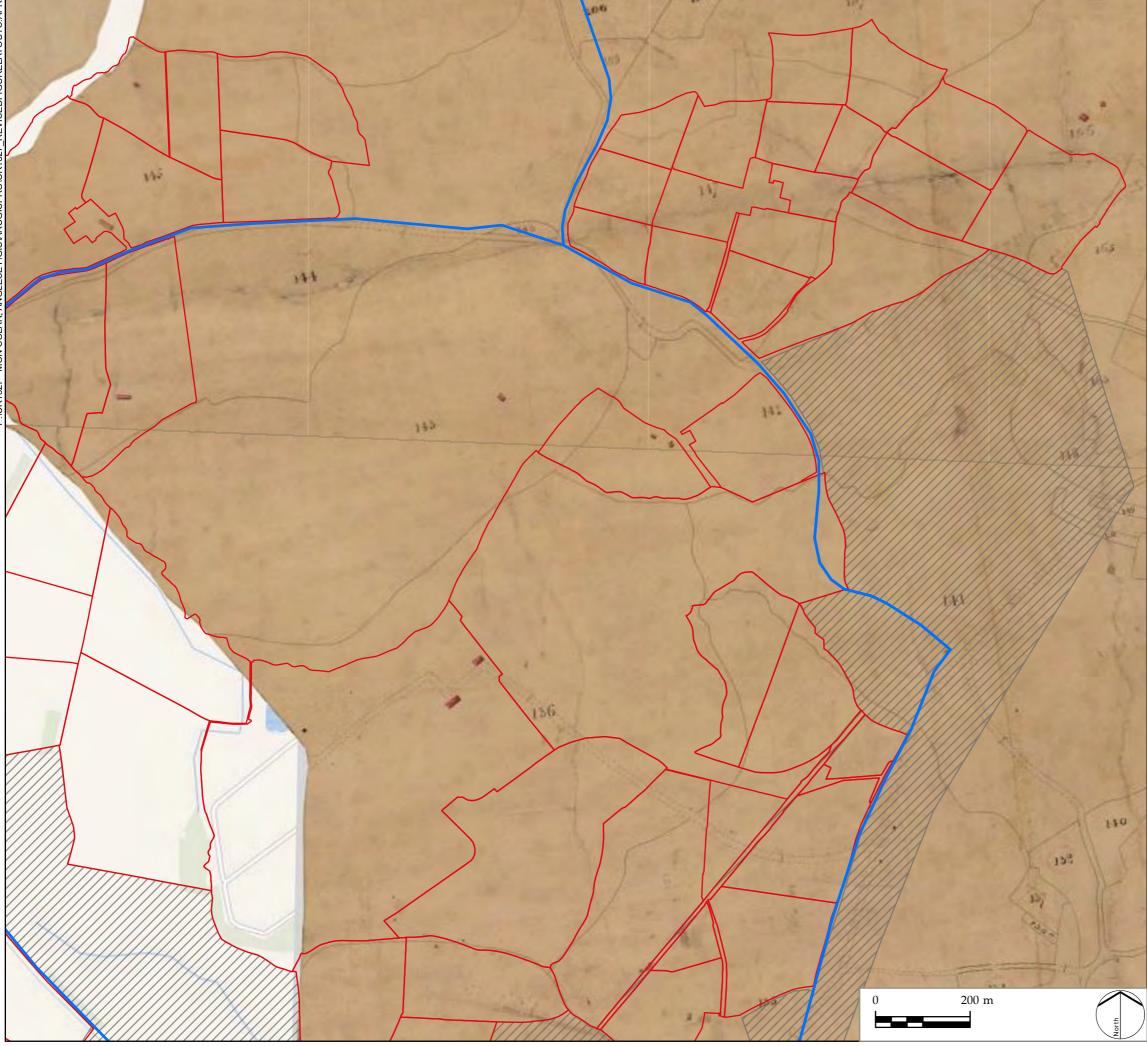
Andover 25/07/2024 Draft

T: 01264 347	630
DRAWN	DL
CHECKED	JS
APPROVED	JS

## DWG. NO. 27

No dimensions are to be scaled from this drawing. All dimensions are to be checked on site. Area measurements for indicative purposes only. @ LDA Design Consulting Ltd. Quality Assured to BS EN ISO 9001:2015© Cotswold Archaeology: 2024 Sources: Ordnance Survey, Natural Resource Wales, Isle of Anglesey

County Council



This drawing may contain: Ordnance Survey material by permission of Ordnance Survey on behalf of the Controller of Her Majesty's Stationery Office © Crown Copyright, All rights reserved.2024 Reference number 0100031673. OS Open data / © Natural England / © DEFRA / © DECC / © Historic England / © Environment Agency. Contains Ordnance Survey data. Aerial Photography -



Site Boundary

Study Area

Cable Route Corridor

Highway Works



PROJECT TITLE PROSIECT MAEN HIR

DRAWING TITLE Amlwch Parish Tithe Map - Maen Hir North

ISSUED BY Andover DATE SCALE @A3 1:8,000 STATUS

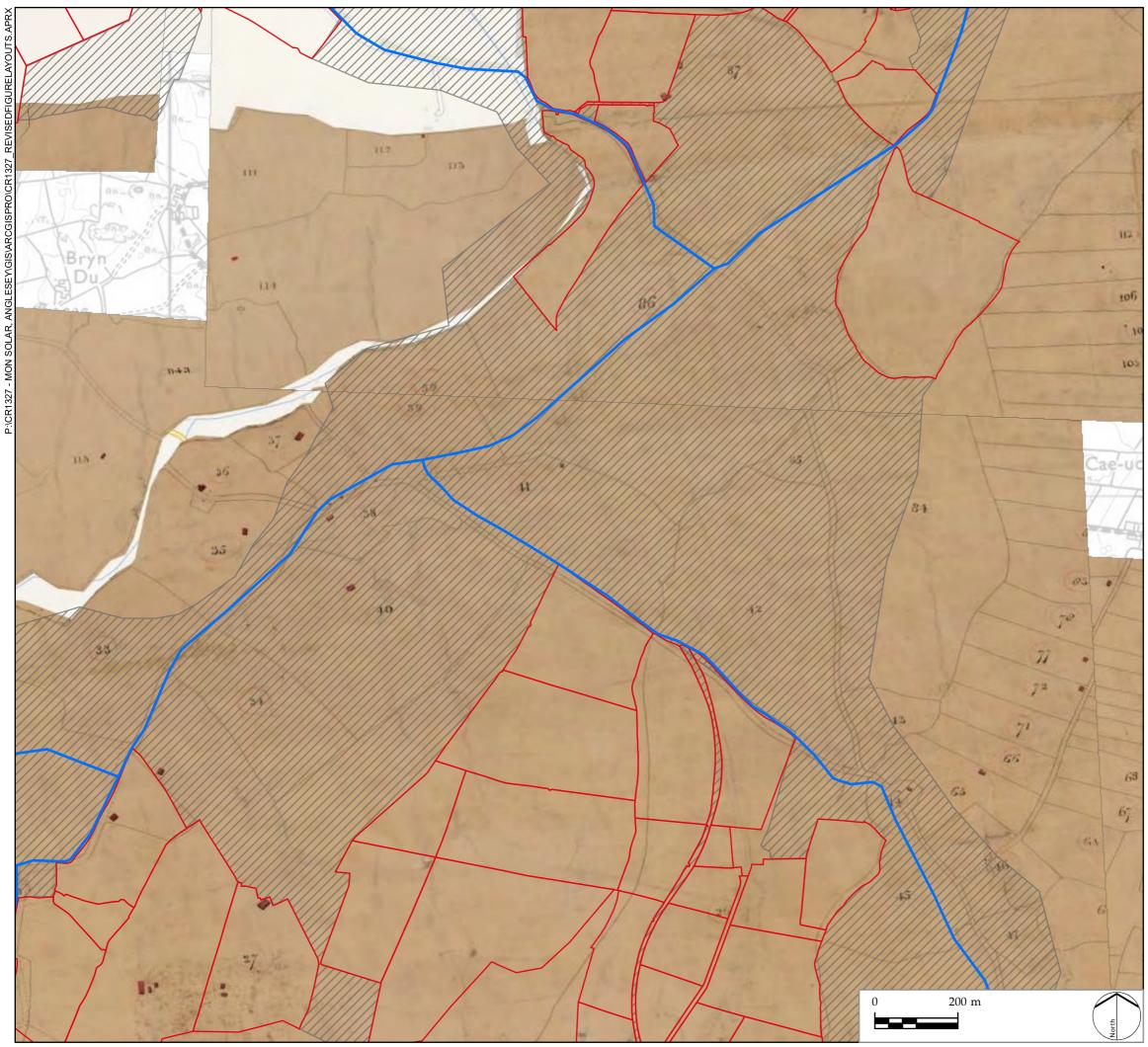
09/07/2024 Draft

T:	01264 34	7 630
DR.	AWN	DL
CH	ECKED	JS
API	PROVED	JS

### DWG. NO. 28

County Council

No dimensions are to be scaled from this drawing. All dimensions are to be checked on site. Area measurements for indicative purposes only. @ LDA Design Consulting Ltd. Quality Assured to BS EN ISO 9001:2015© Cotswold Archaeology: 2024 Sources: Ordnance Survey, Natural Resource Wales, Isle of Anglesey



This drawing may contain: Ordnance Survey material by permission of Ordnance Survey on behalf of the Controller of Her Majesty's Stationery Office © Crown Copyright, All rights reserved.2024 Reference number 0100031673. OS Open data / © Natural England / © DEFRA / © DECC / © Historic England / © Environment Agency. Contains Ordnance Survey data. Aerial Photography -

### LEGEND



Site Boundary

Study Area

Cable Route Corridor

Highway Works



PROJECT TITLE **PROSIECT MAEN HIR** 

DRAWING TITLE Llanbadrig and Amlwch Parish Tithe Map - Maen Hir North and Central

ISSUED BY DATE SCALE @A3 1:9,000 STATUS

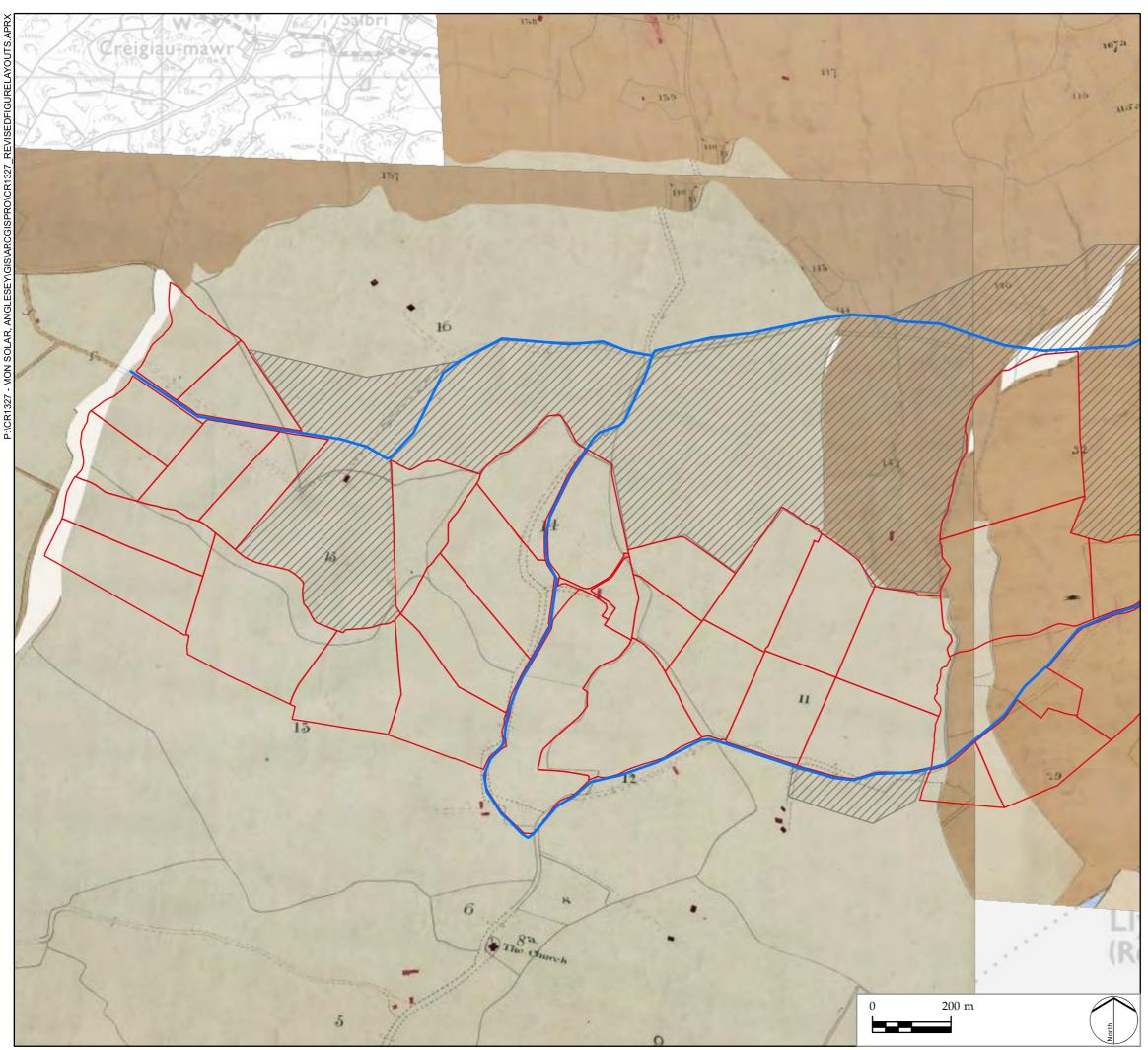
Andover 09/07/2024 Draft

T:	01264 34	7 630
DR/	AWN	DL
CH	ECKED	JS
API	PROVED	JS

### DWG. NO. 29

No dimensions are to be scaled from this drawing. All dimensions are to be checked on site. Area measurements for indicative purposes only. @ LDA Design Consulting Ltd. Quality Assured to BS EN ISO 9001:2015© Cotswold Archaeology: 2024

Sources: Ordnance Survey, Natural Resource Wales, Isle of Anglesey County Council



This drawing may contain: Ordnance Survey material by permission of Ordnance Survey on behalf of the Controller of Her Majesty's Stationery Office © Crown Copyright, All rights reserved.2024 Reference number 0100031673. OS Open data / © Natural England / © DEFRA / © DECC / © Historic England / © Environment Agency. Contains Ordnance Survey data. Aerial Photography -

### LEGEND



Site Boundary

Study Area

Cable Route Corridor

Highway Works



PROJECT TITLE PROSIECT MAEN HIR

DRAWING TITLE Rhodygeidio and Amlwch Parish Tithe Maps - Maen Hir Central

ISSUED BY Andover DATE SCALE @A3 1:9,500 STATUS

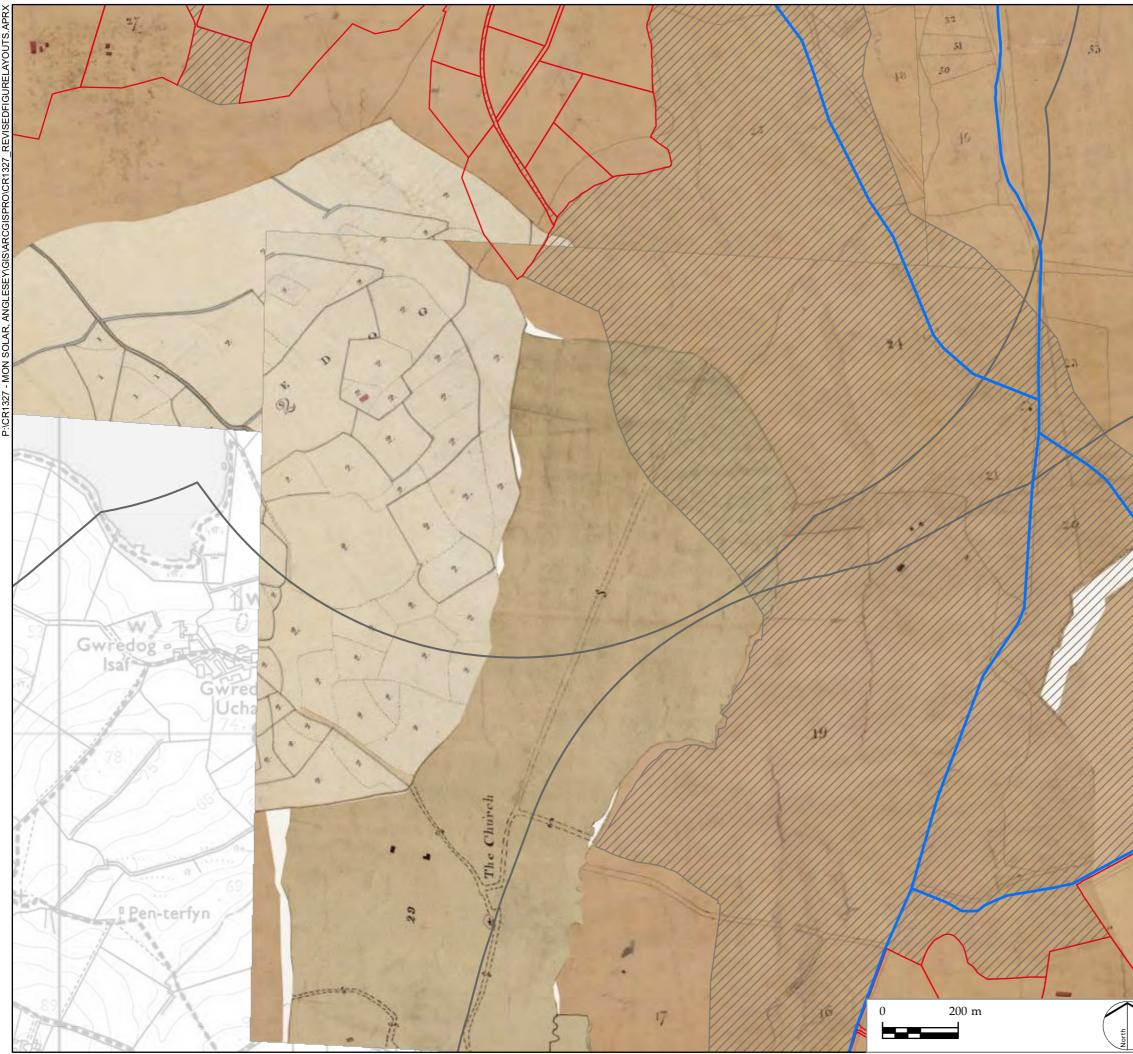
09/07/2024 Draft

T:	01264 34	7 630
DR.	AWN	DL
CH	ECKED	JS
API	PROVED	JS

### DWG. NO. 30

No dimensions are to be scaled from this drawing. All dimensions are to be checked on site. Area measurements for indicative purposes only. @ LDA Design Consulting Ltd. Quality Assured to BS EN ISO 9001:2015© Cotswold Archaeology: 2024 Sources: Ordnance Survey, Natural Resource Wales, Isle of Anglesey

County Council



This drawing may contain: Ordnance Survey material by permission of Ordnance Survey on behalf of the Controller of Her Majesty's Stationery Office © Crown Copyright, All rights reserved.2024 Reference number 0100031673. OS Open data / © Natural England / © DEFRA / © DECC / © Historic England / © Environment Agency. Contains Ordnance Survey data. Aerial Photography -

### LEGEND



Site Boundary

Study Area

Cable Route Corridor

Highway Works



PROJECT TITLE PROSIECT MAEN HIR

DRAWING TITLE Rhodygeidio and Amlwch Parish Tithe Maps - Maen Hir Central

ISSUED BY Andover DATE SCALE @A3 1:10,000 STATUS

25/07/2024 Draft

T:	01264 34	7 630
DR.	AWN	DL
CH	ECKED	JS
API	PROVED	JS

## DWG. NO. 31

County Council

No dimensions are to be scaled from this drawing. All dimensions are to be checked on site. Area measurements for indicative purposes only. @ LDA Design Consulting Ltd. Quality Assured to BS EN ISO 9001:2015© Cotswold Archaeology: 2024 Sources: Ordnance Survey, Natural Resource Wales, Isle of Anglesey